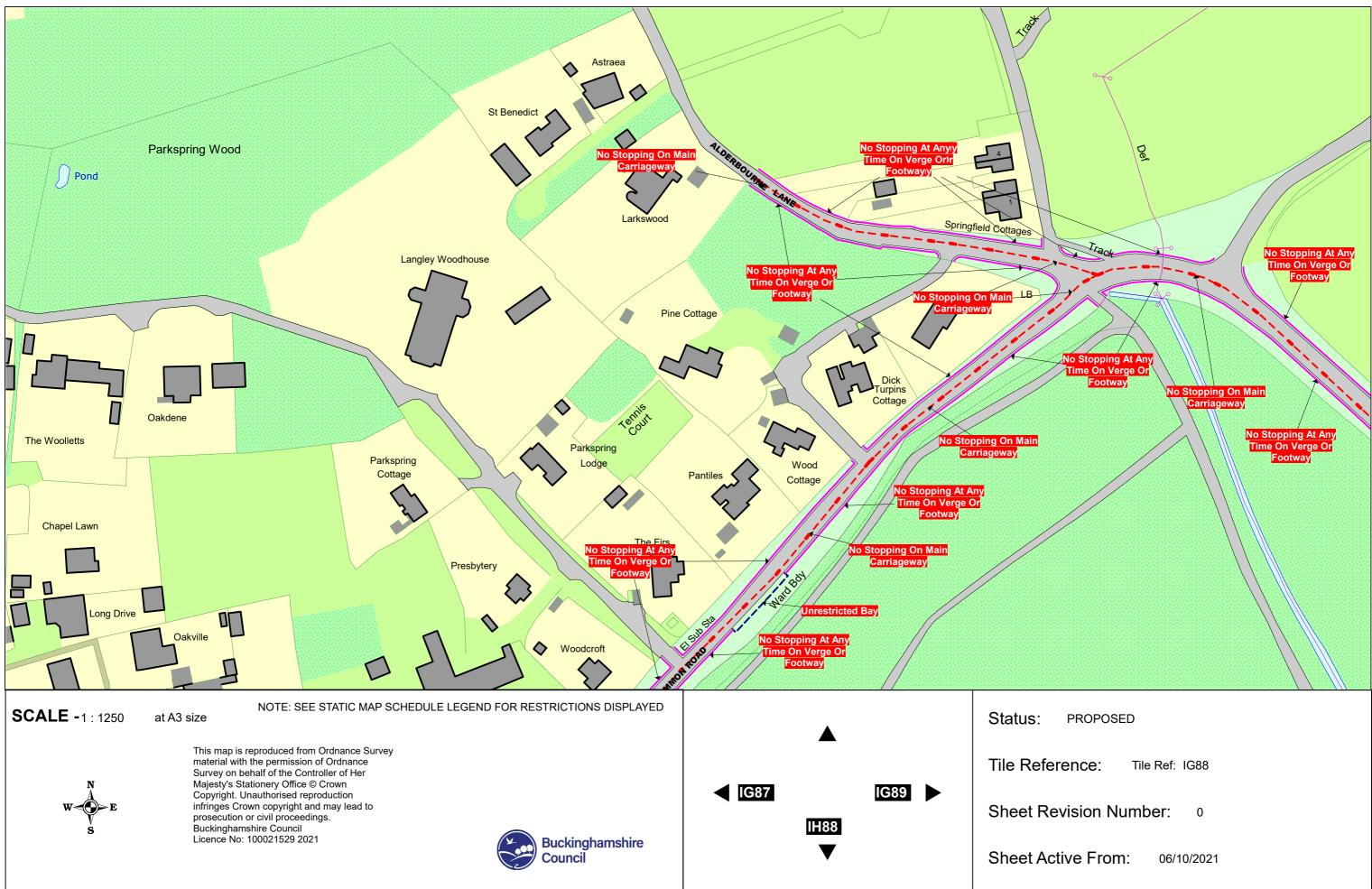
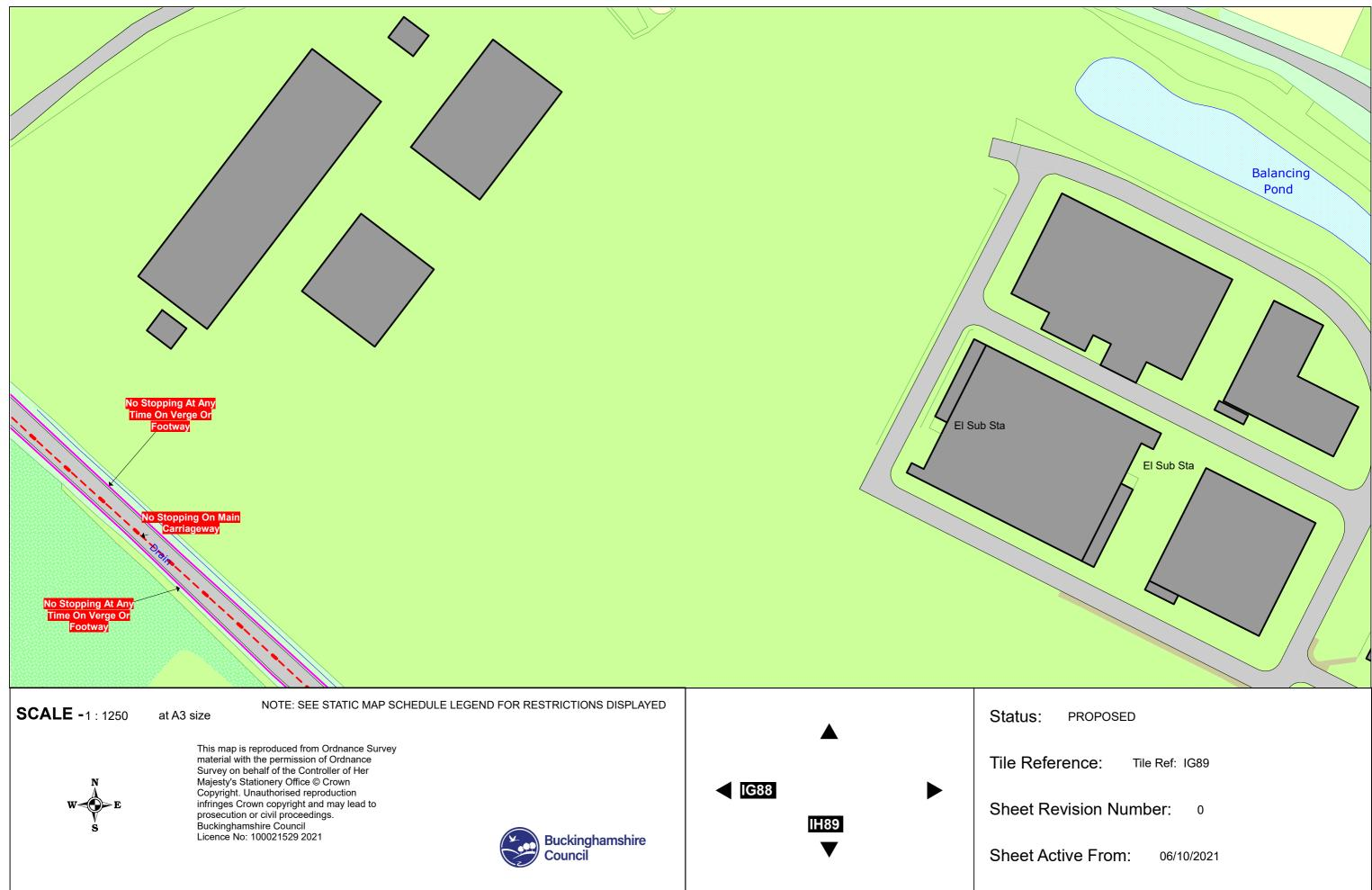
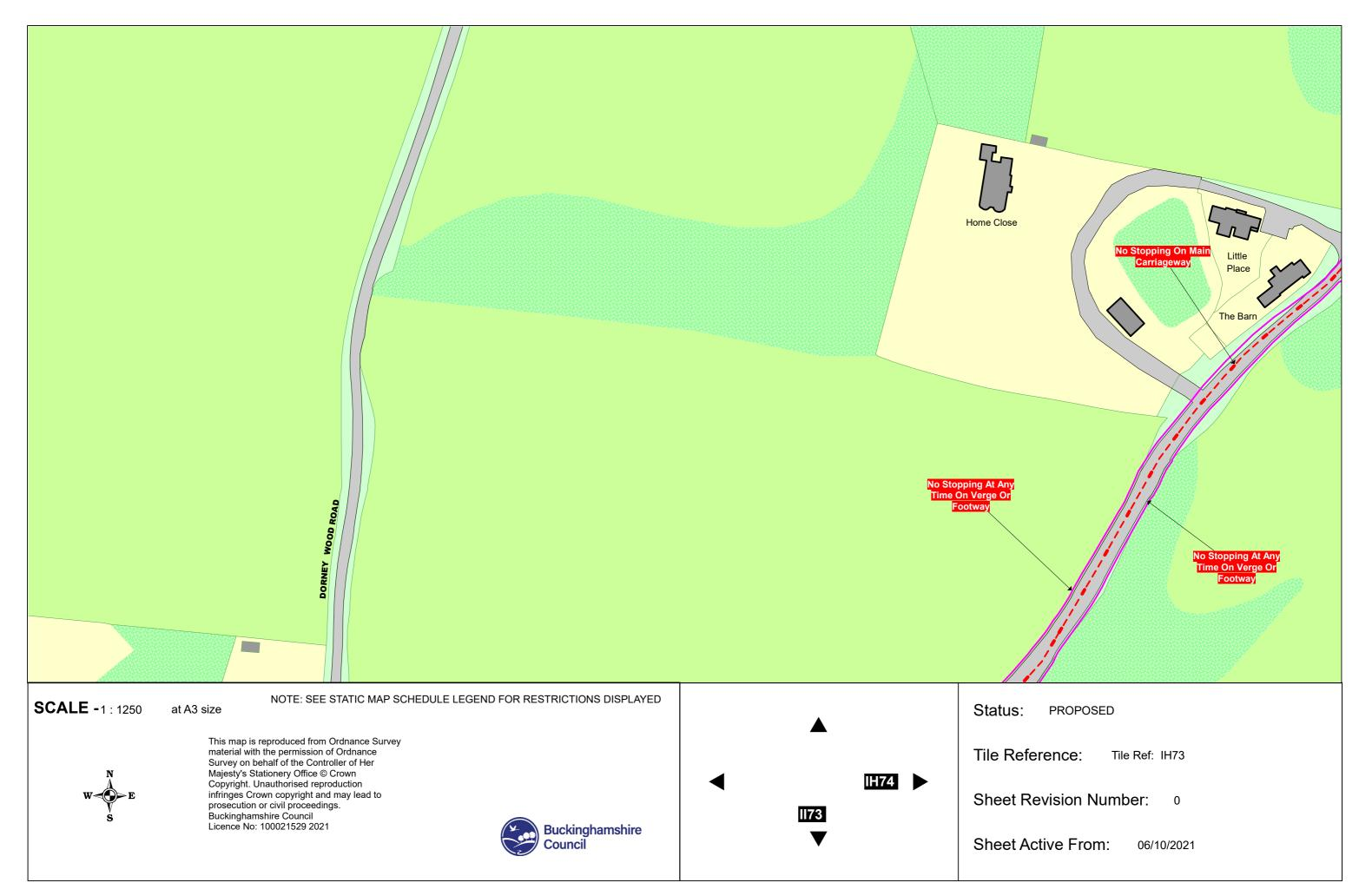


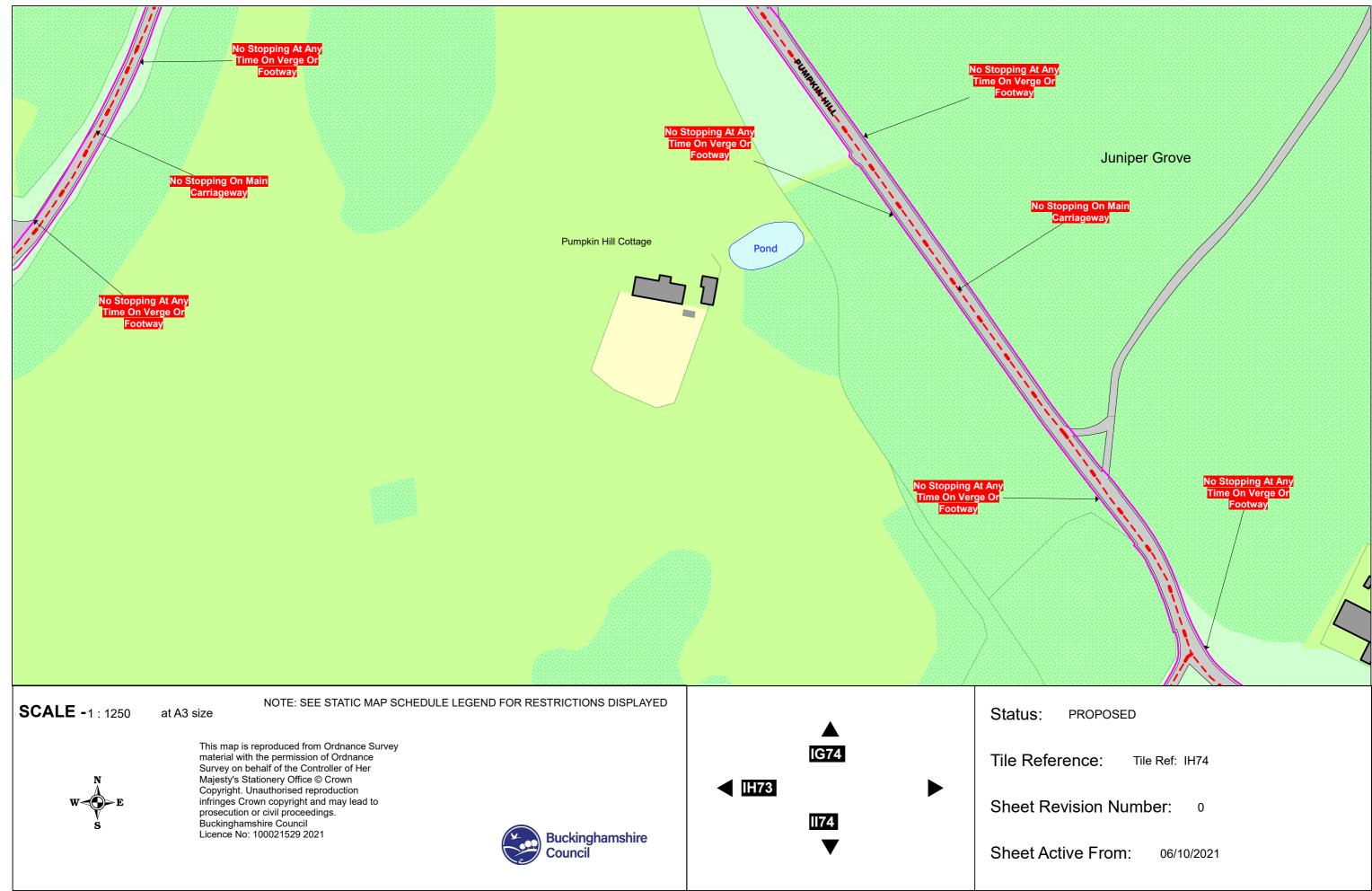
Drain Pond Peter Pan Cottage Lake Pond Upton House 6 Tennis Court Tennis Court -----No Stopping On Mai Carriageway Stopping On M Fulmer Common House NOTE: SEE STATIC MAP SCHEDULE LEGEND FOR RESTRICTIONS DISPLAYED **SCALE -**1 : 1250 at A3 size Status: This map is reproduced from Ordnance Survey material with the permission of Ordnance Tile Reference: Survey on behalf of the Controller of Her Majesty's Stationery Office © Crown IG85 IG87 Copyright. Unauthorised reproduction infringes Crown copyright and may lead to prosecution or civil proceedings. Buckinghamshire Council Licence No: 100021529 2021 IH86 Buckinghamshire Council

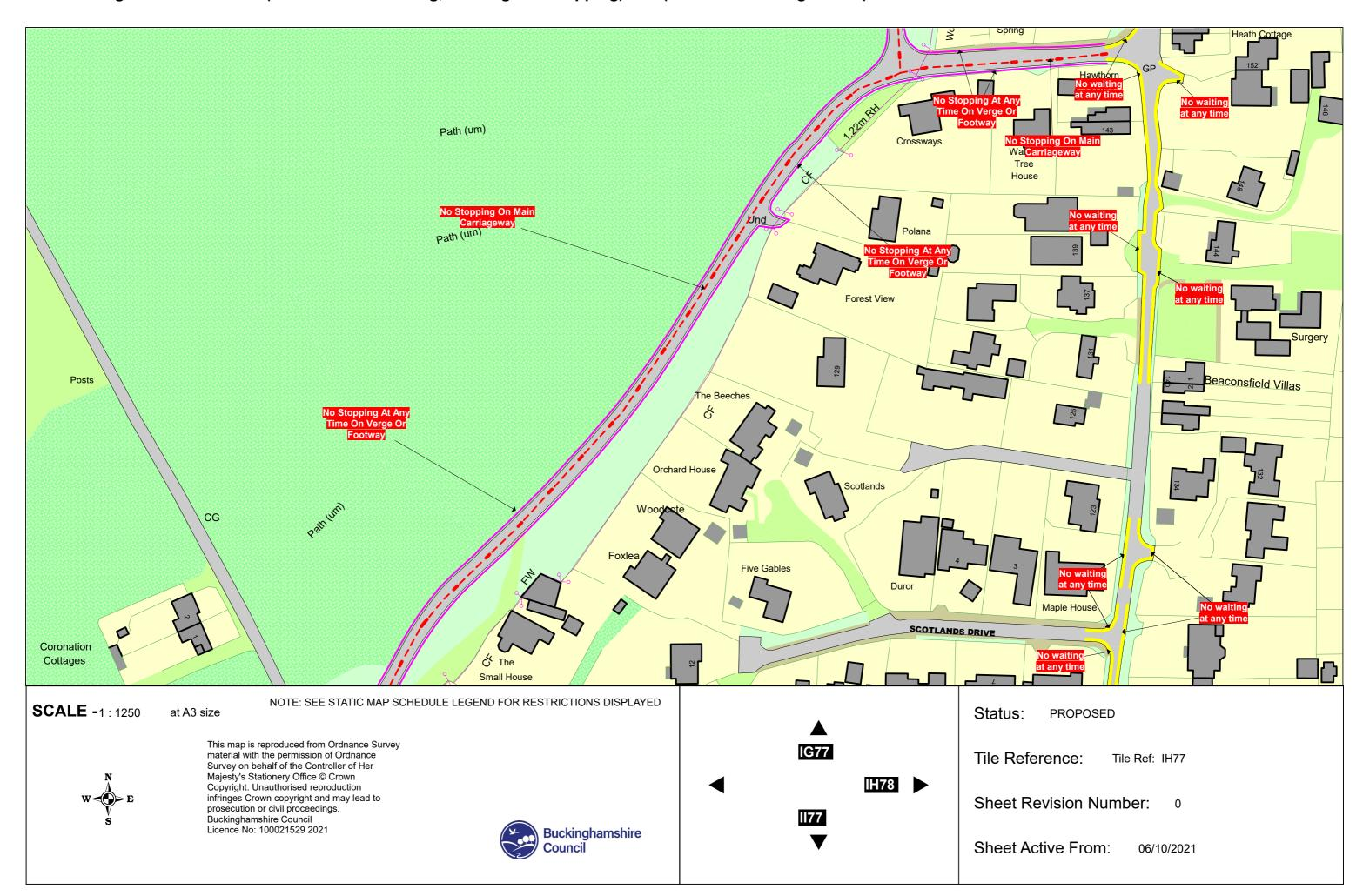






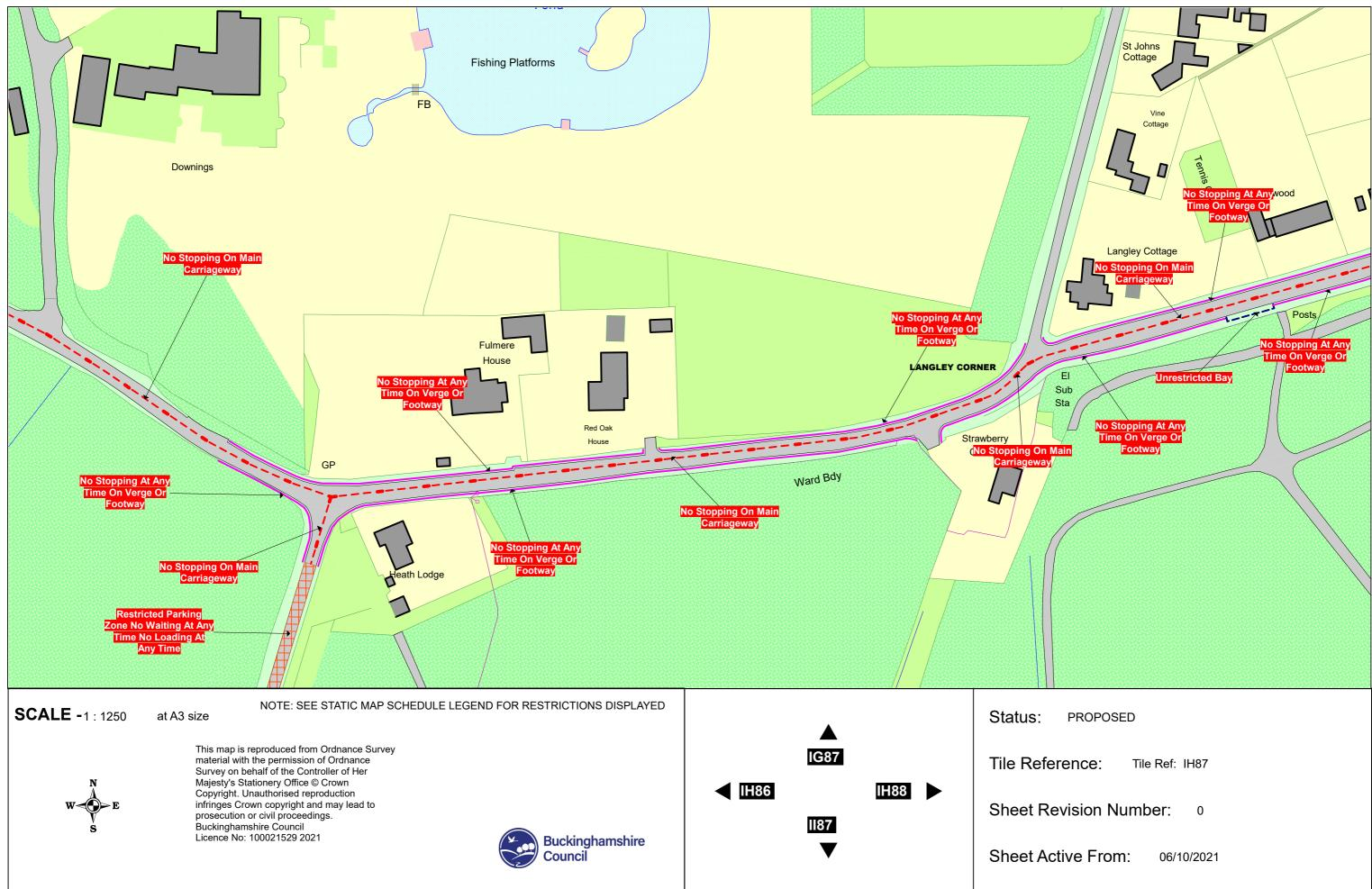


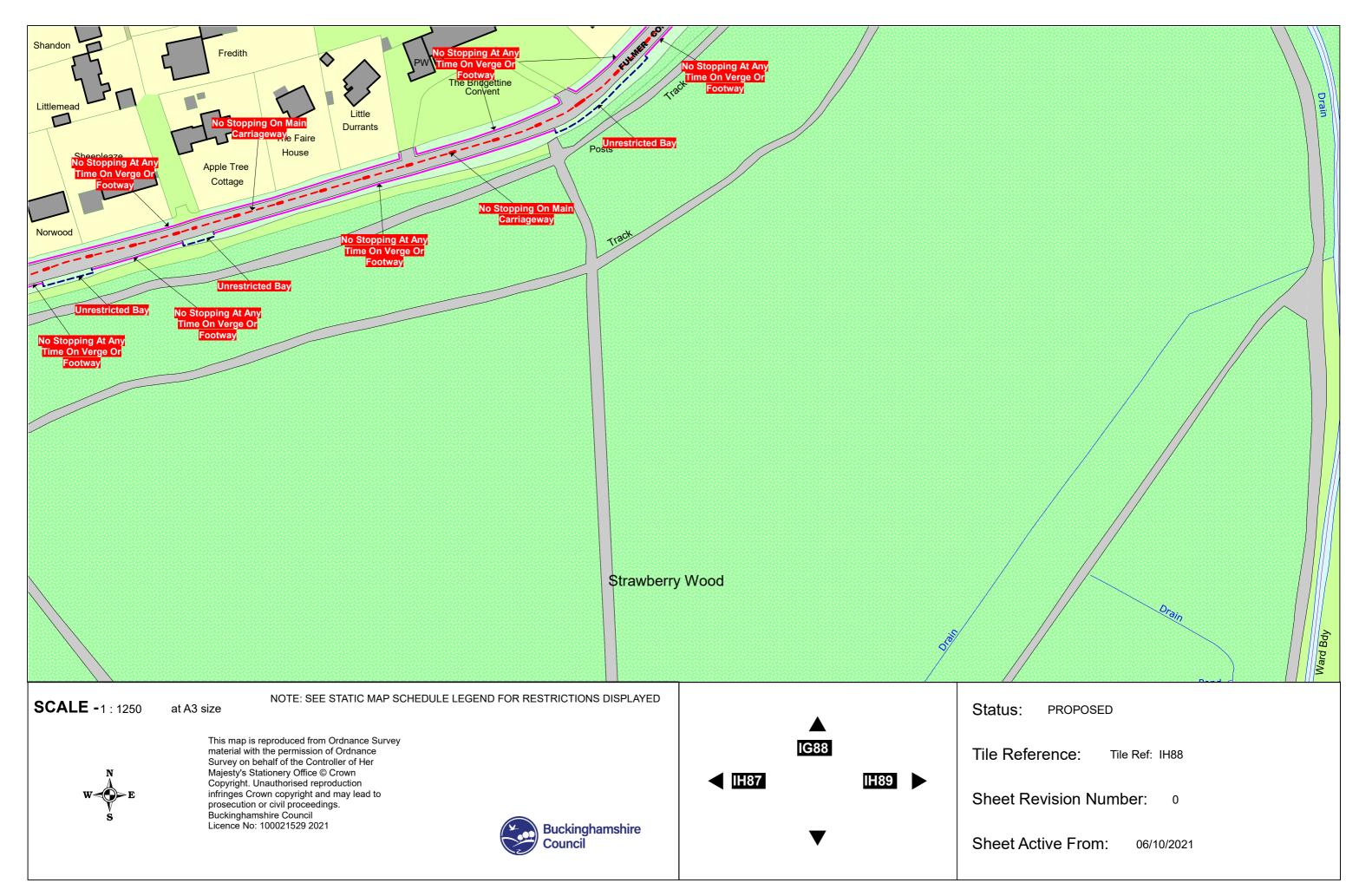


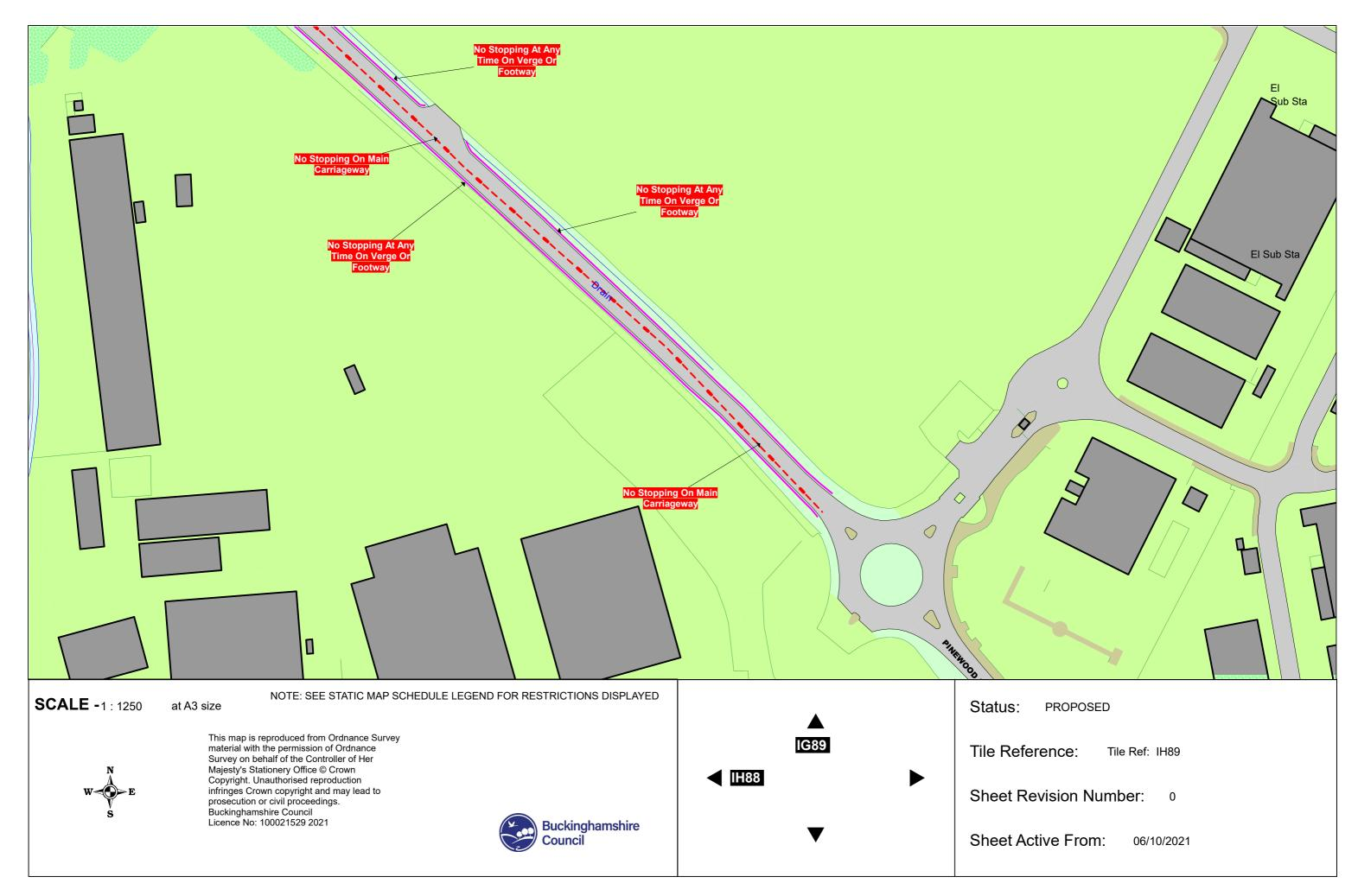


Track Stopping On Ma Carriageway Pond Drain FB Ponc Pond , Fulmer Common Pond 1.22m BB Drain Drain NOTE: SEE STATIC MAP SCHEDULE LEGEND FOR RESTRICTIONS DISPLAYED **SCALE -**1 : 1250 at A3 size Status: This map is reproduced from Ordnance Survey IG86 material with the permission of Ordnance Tile Reference: Survey on behalf of the Controller of Her Majesty's Stationery Office © Crown IH87 Copyright. Unauthorised reproduction infringes Crown copyright and may lead to prosecution or civil proceedings. . Buckinghamshire Council Licence No: 100021529 2021 Buckinghamshire ▼ Council

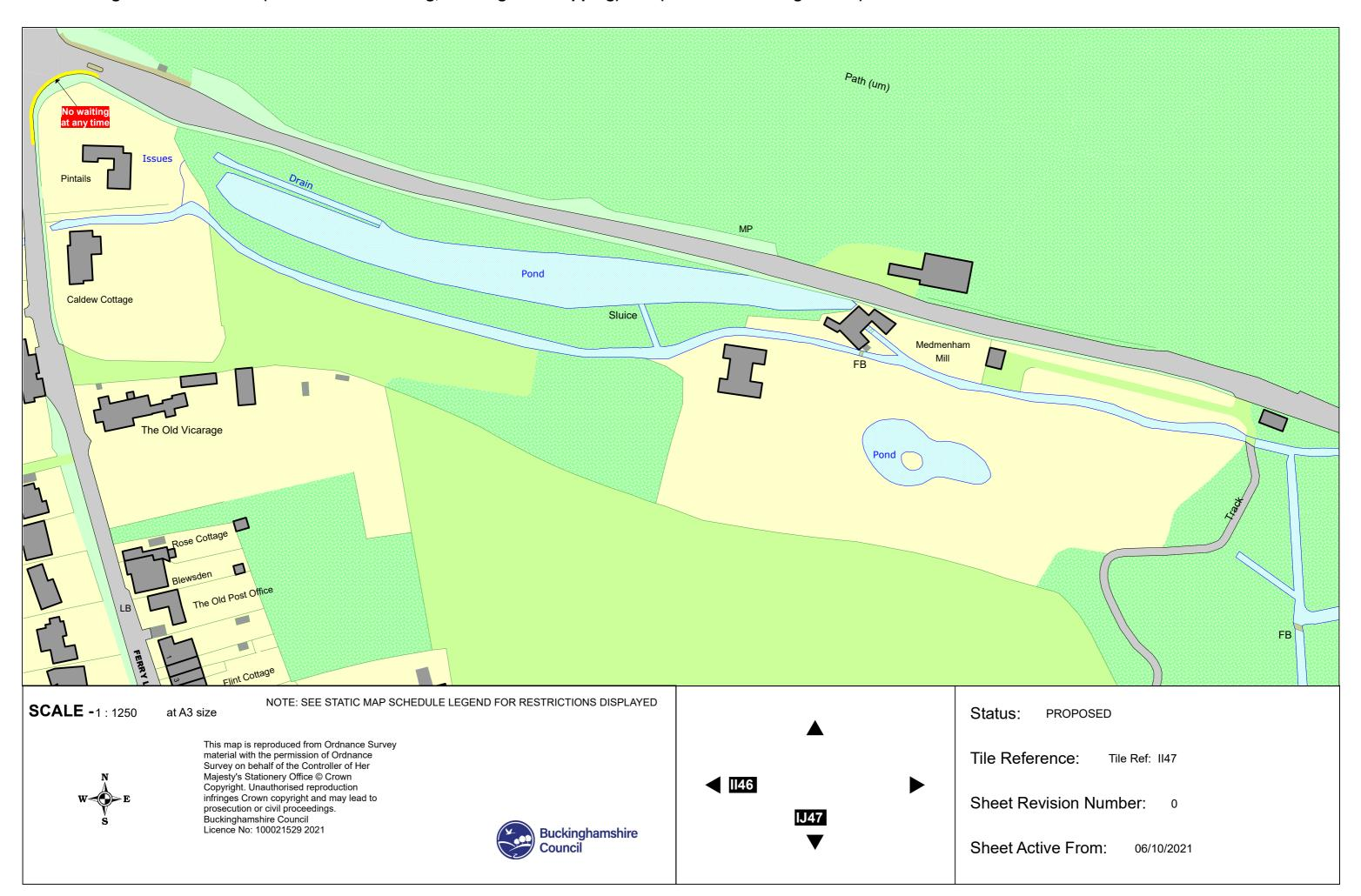




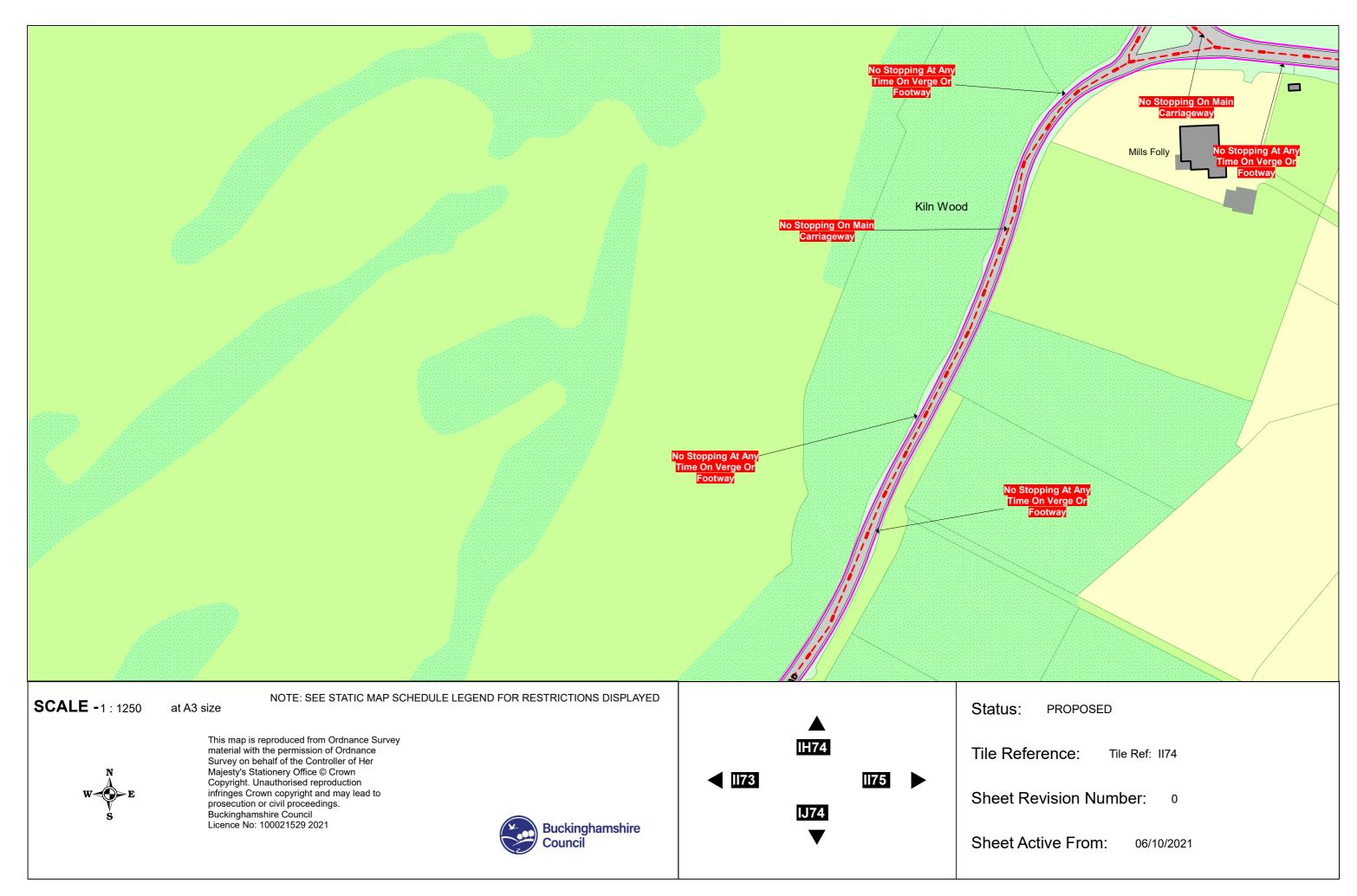


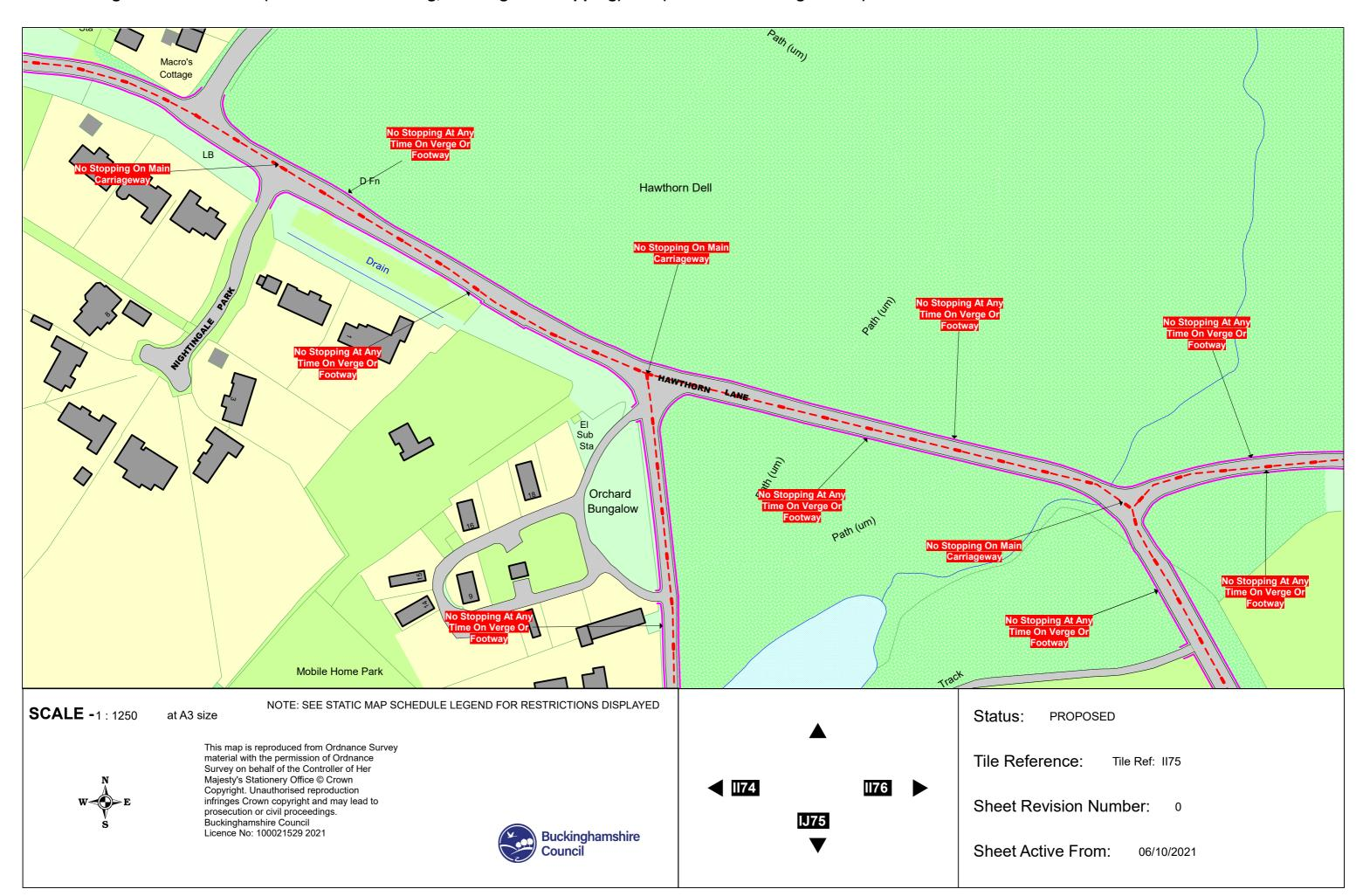


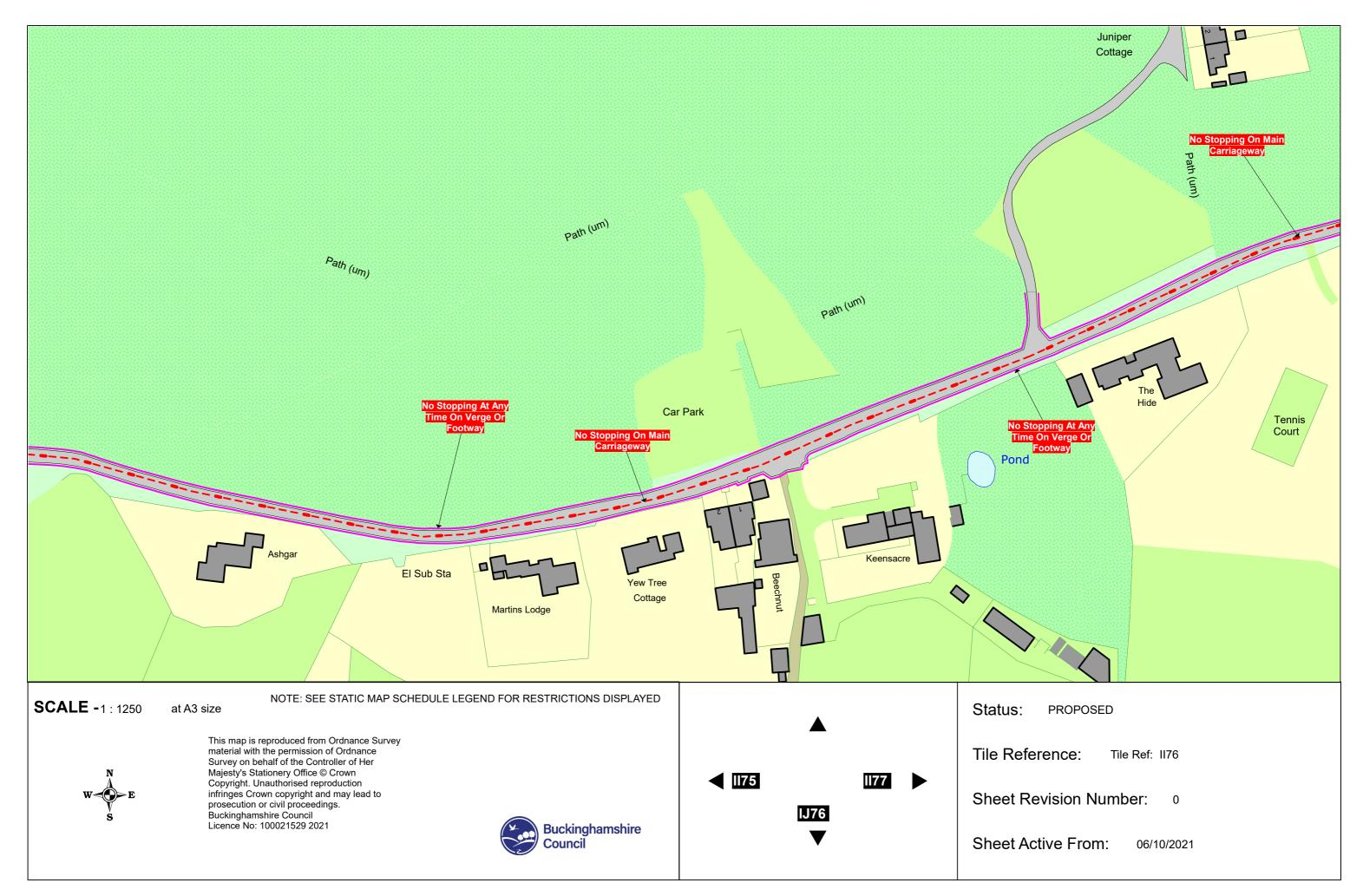


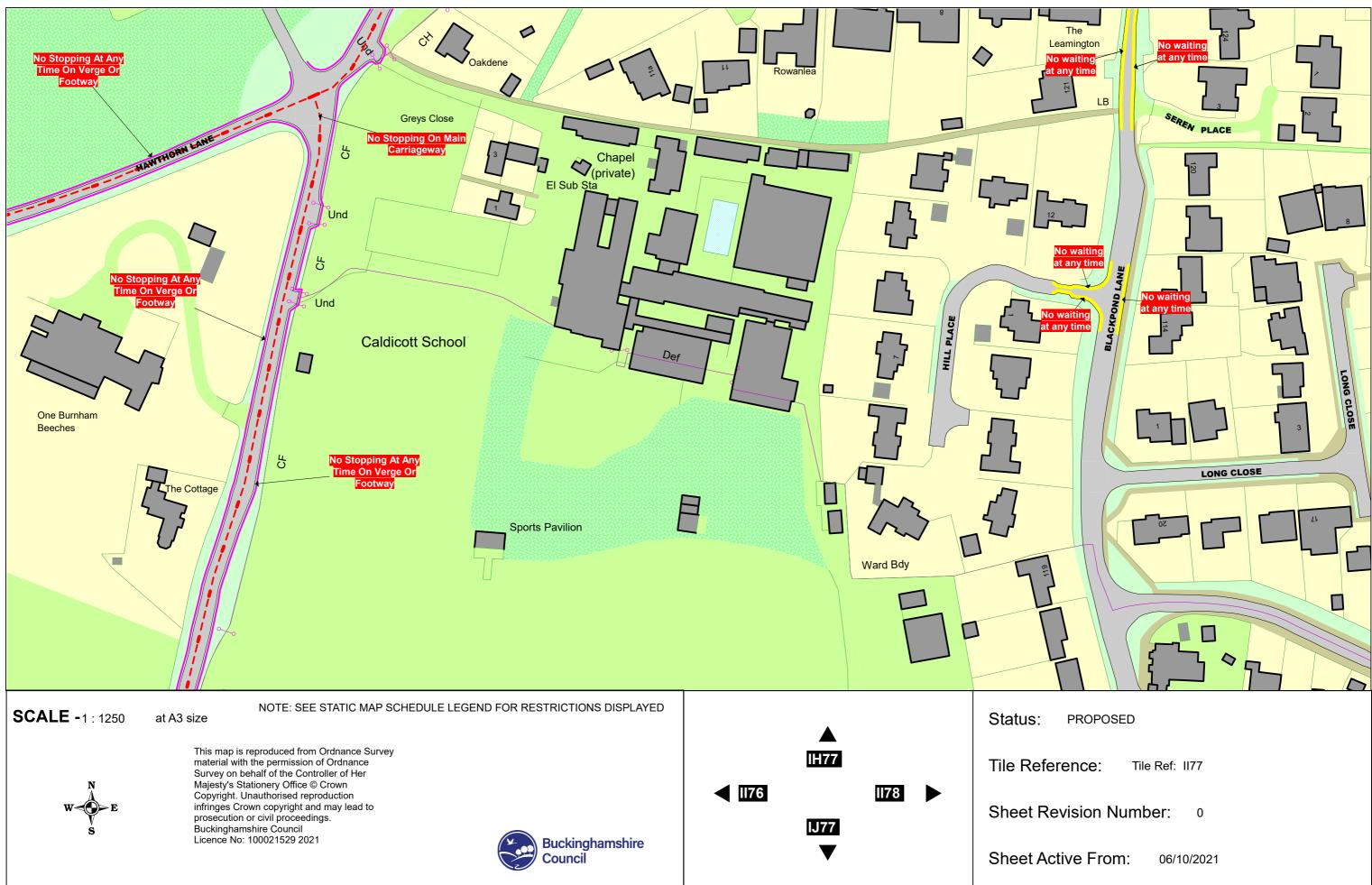




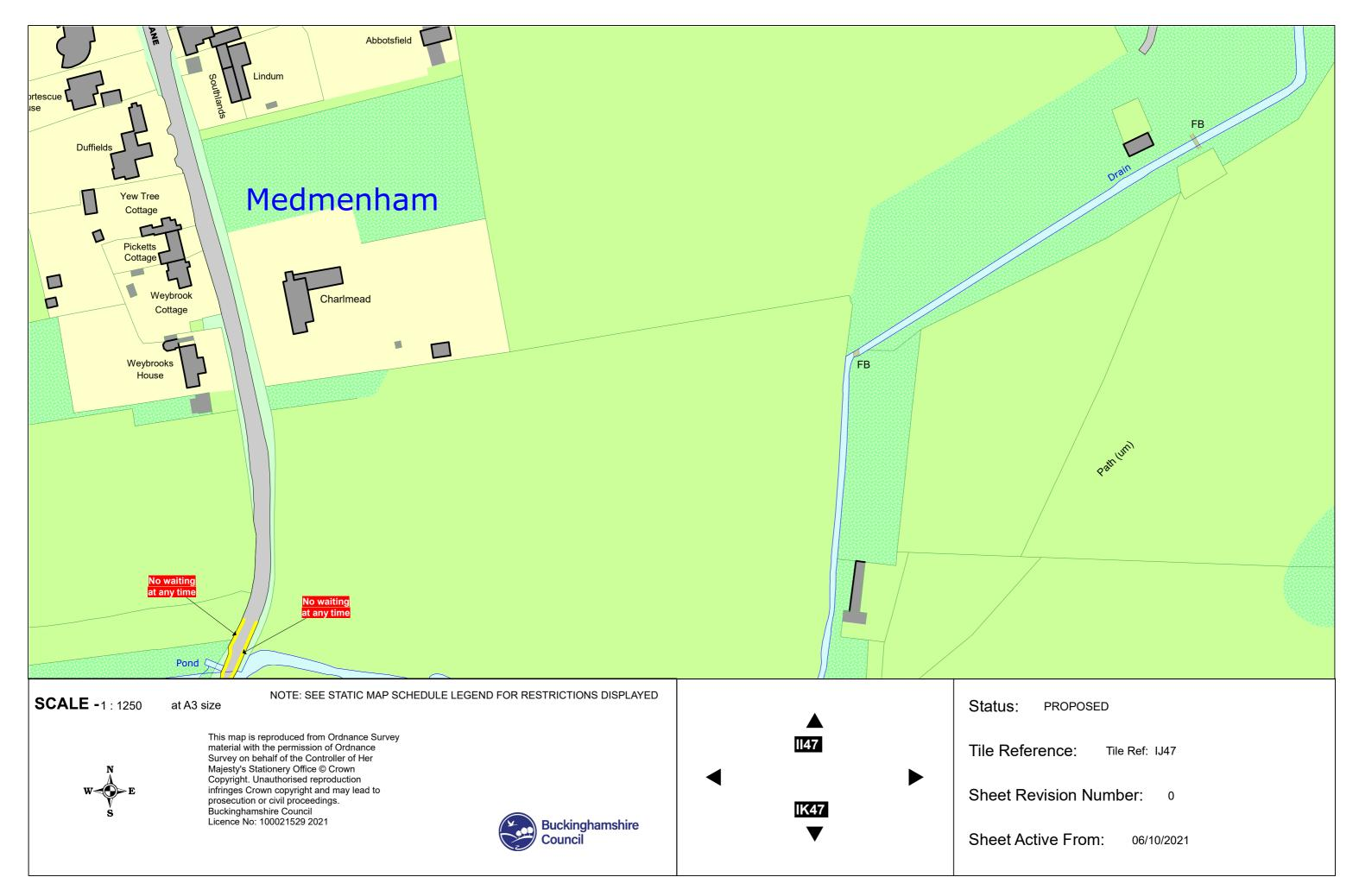


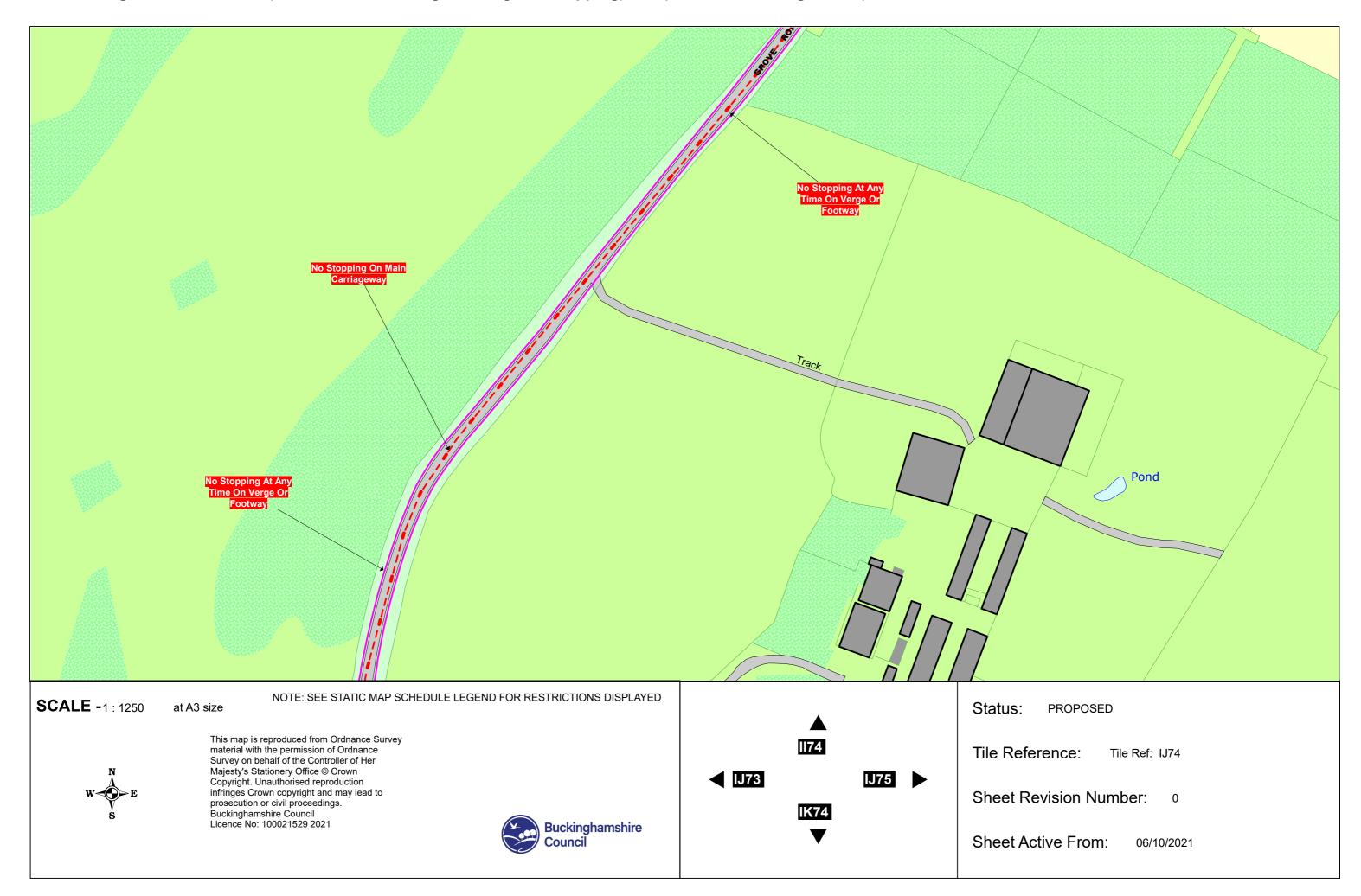


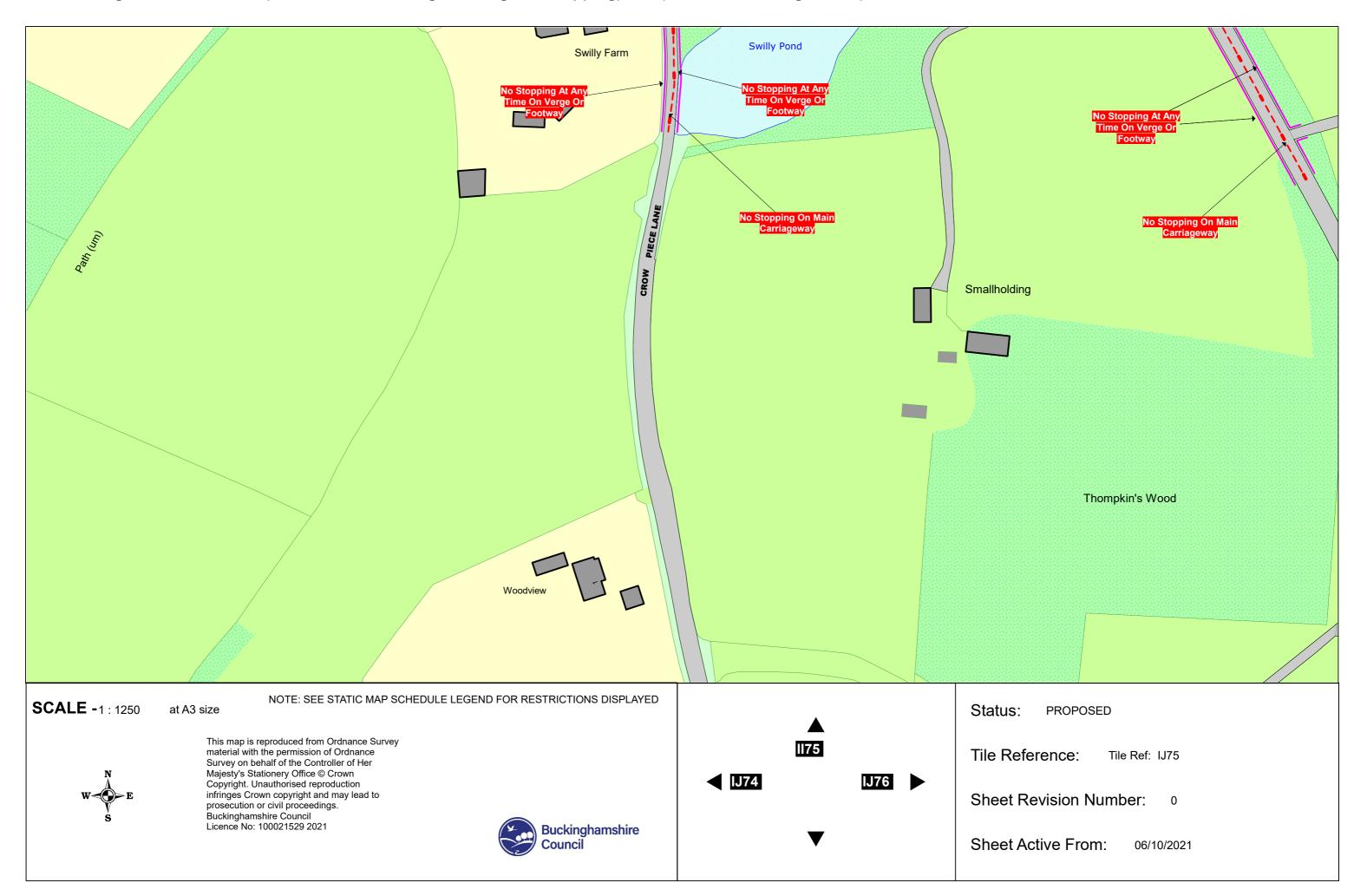


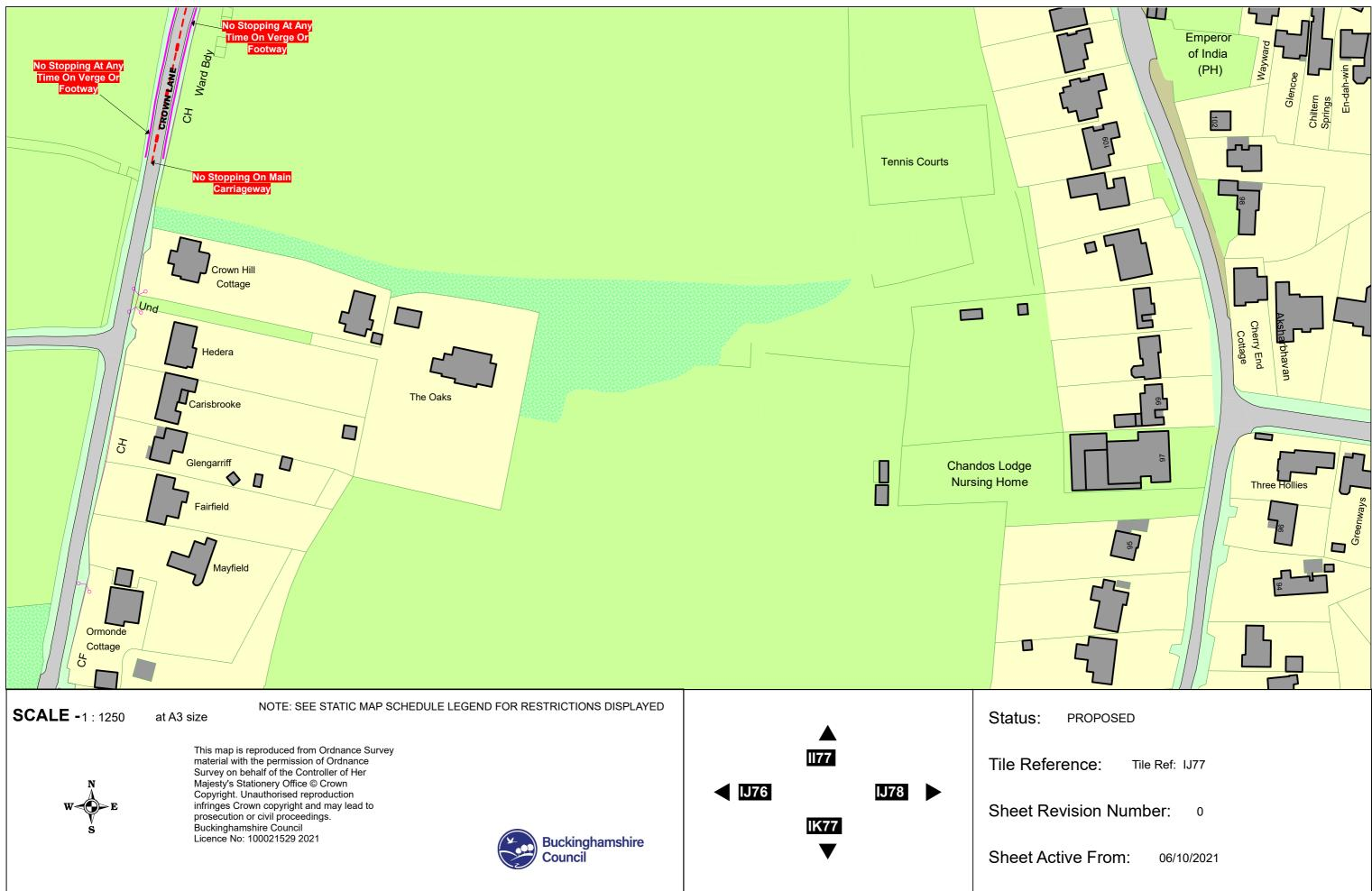


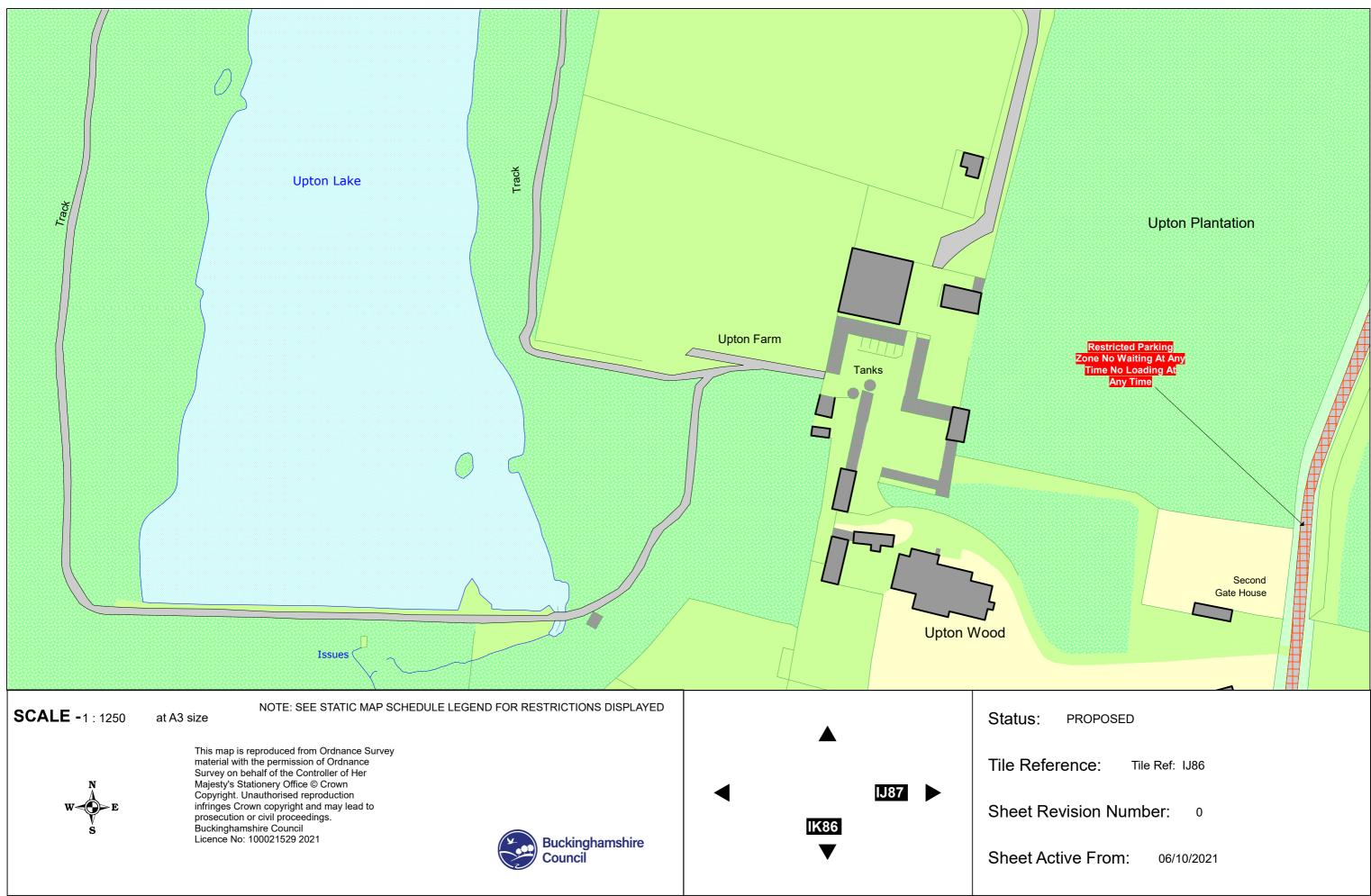


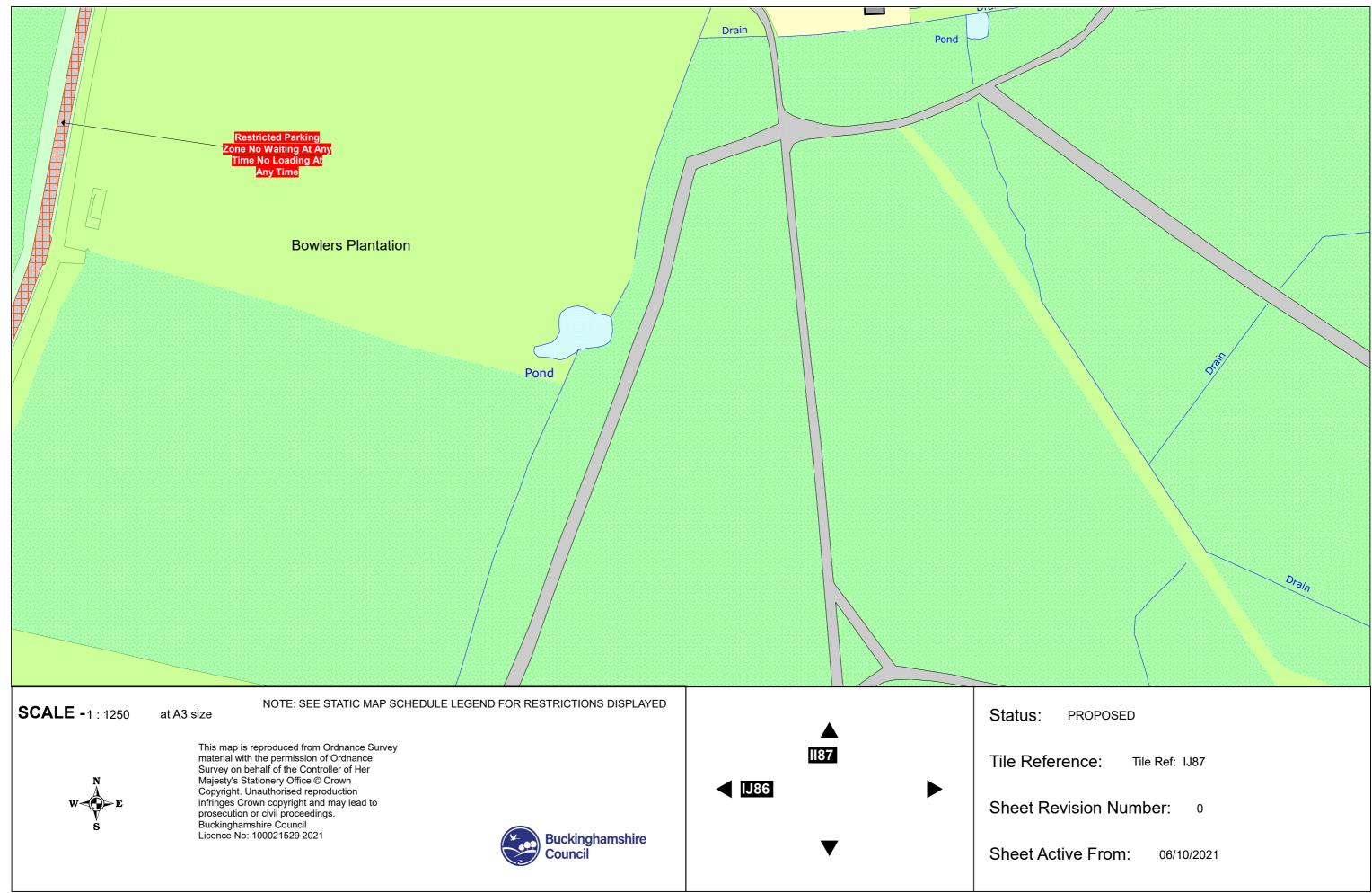


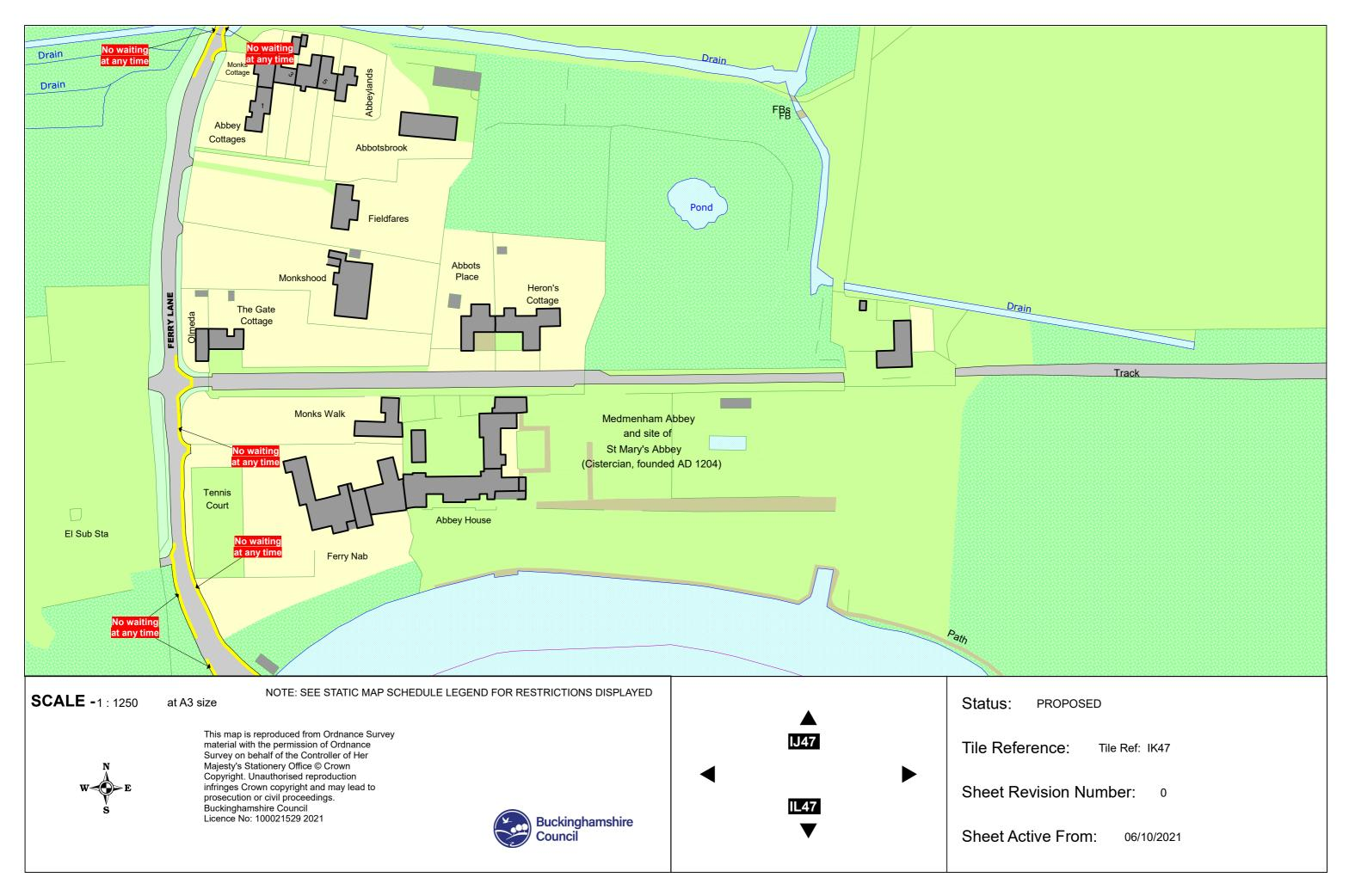


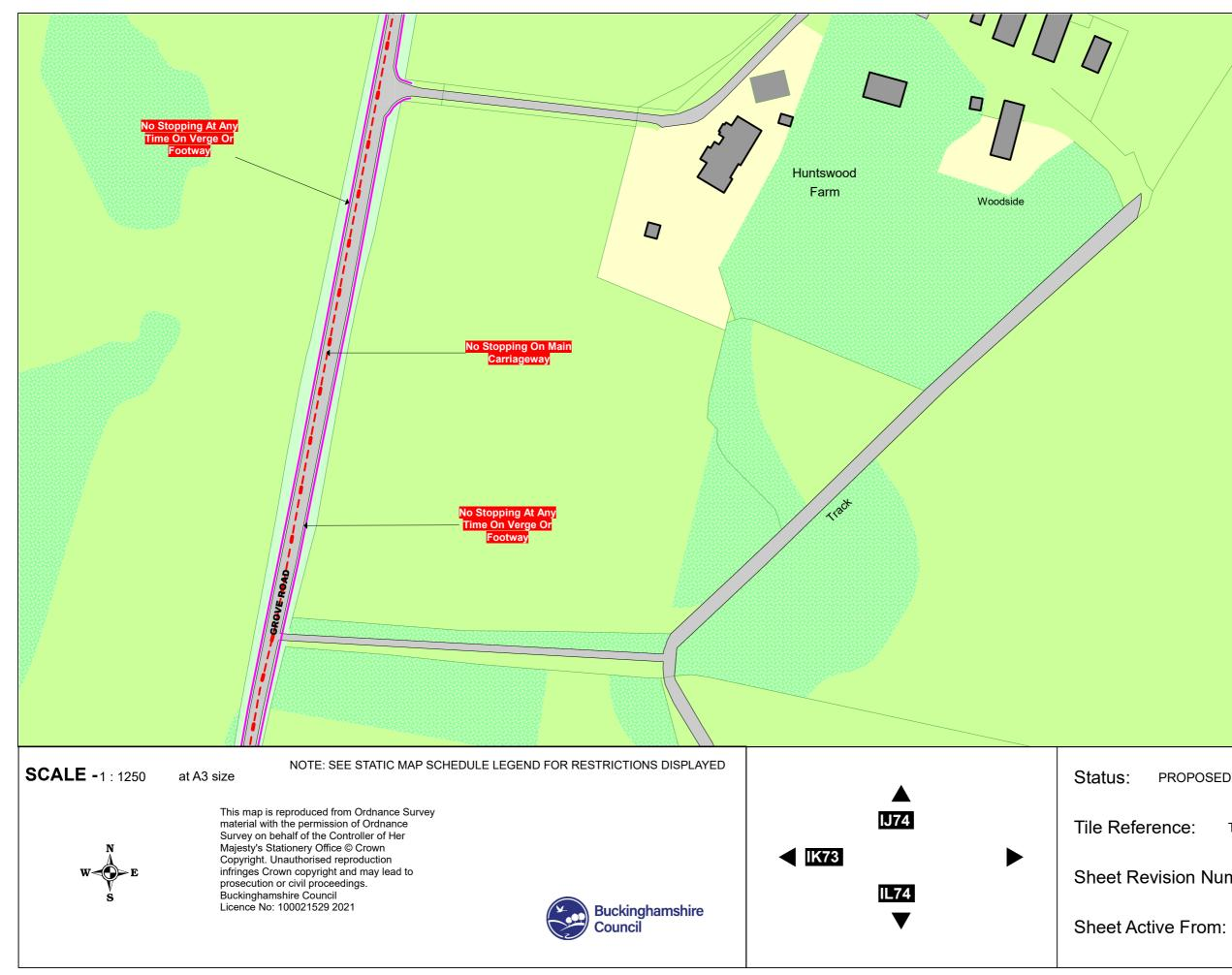












PROPOSED

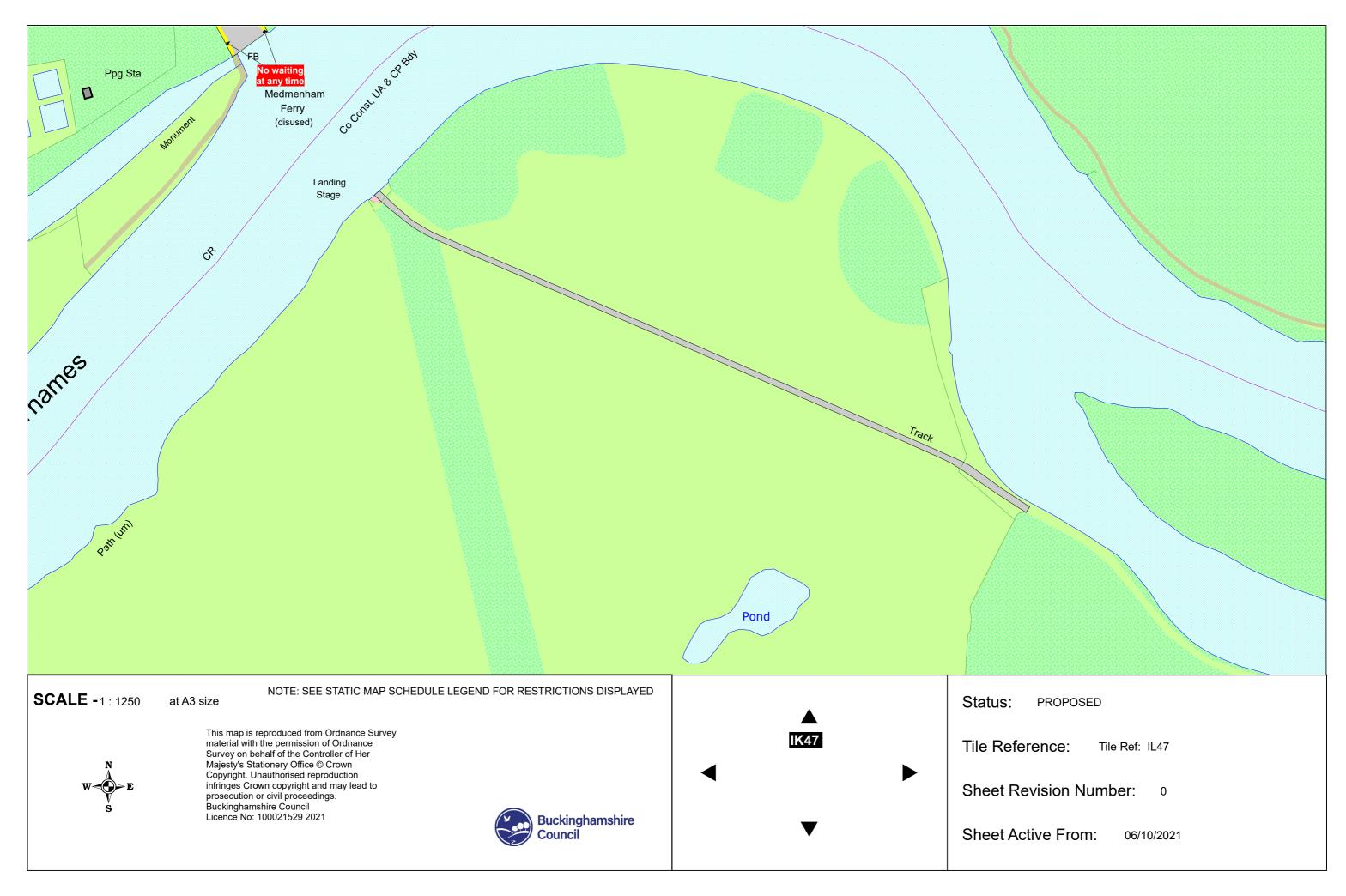
Tile Ref: IK74

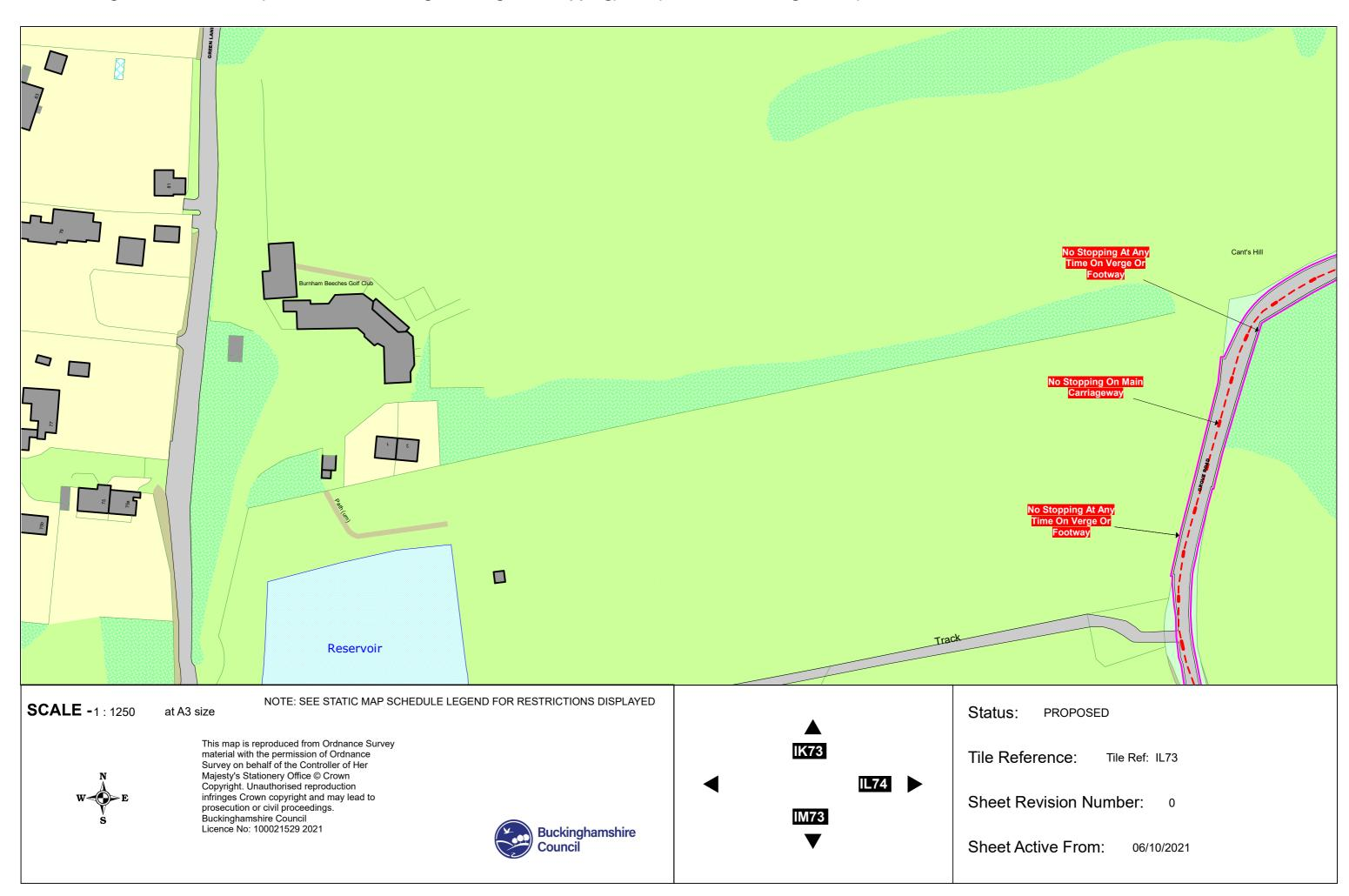
Sheet Revision Number: 0

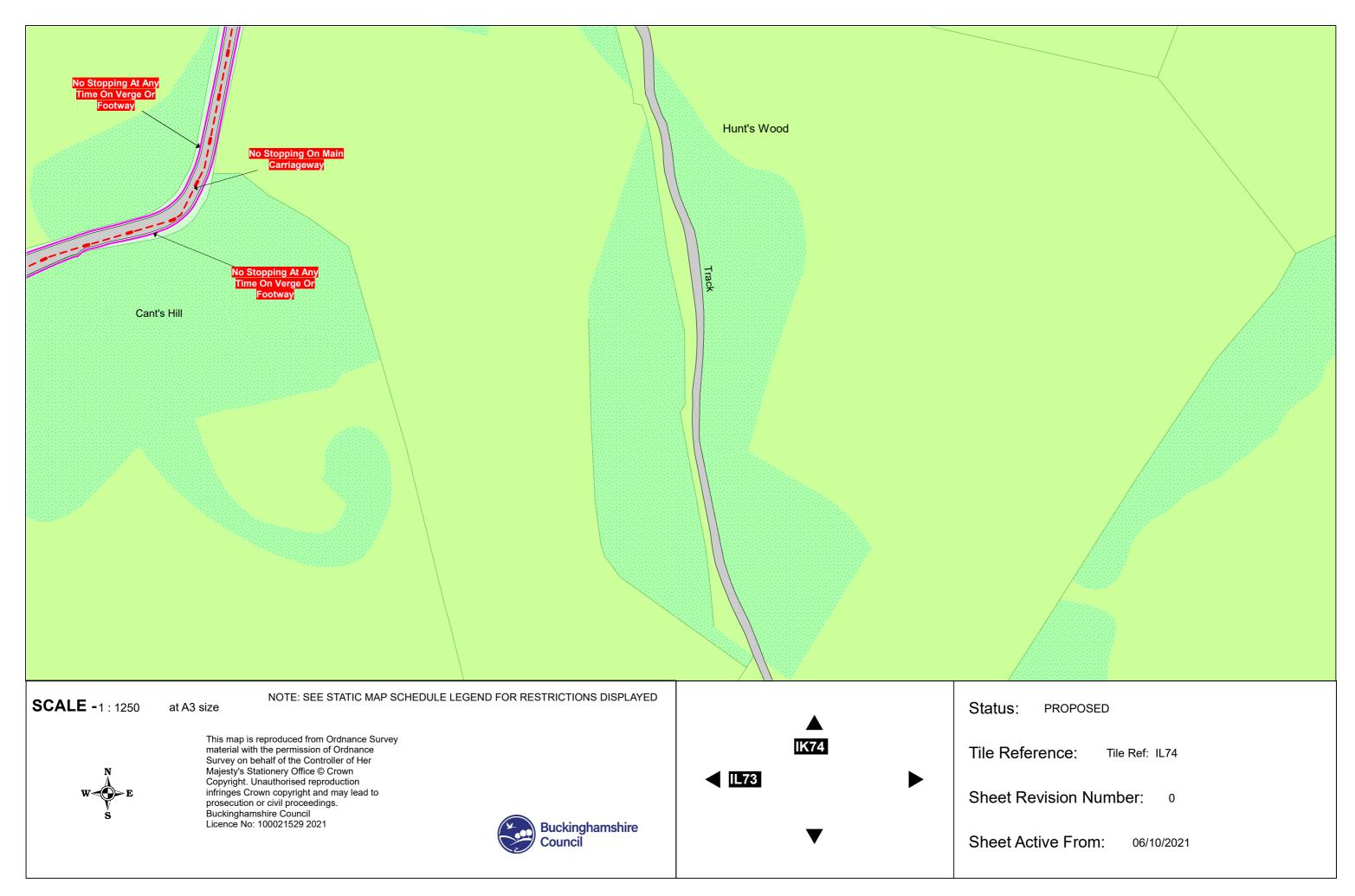
06/10/2021

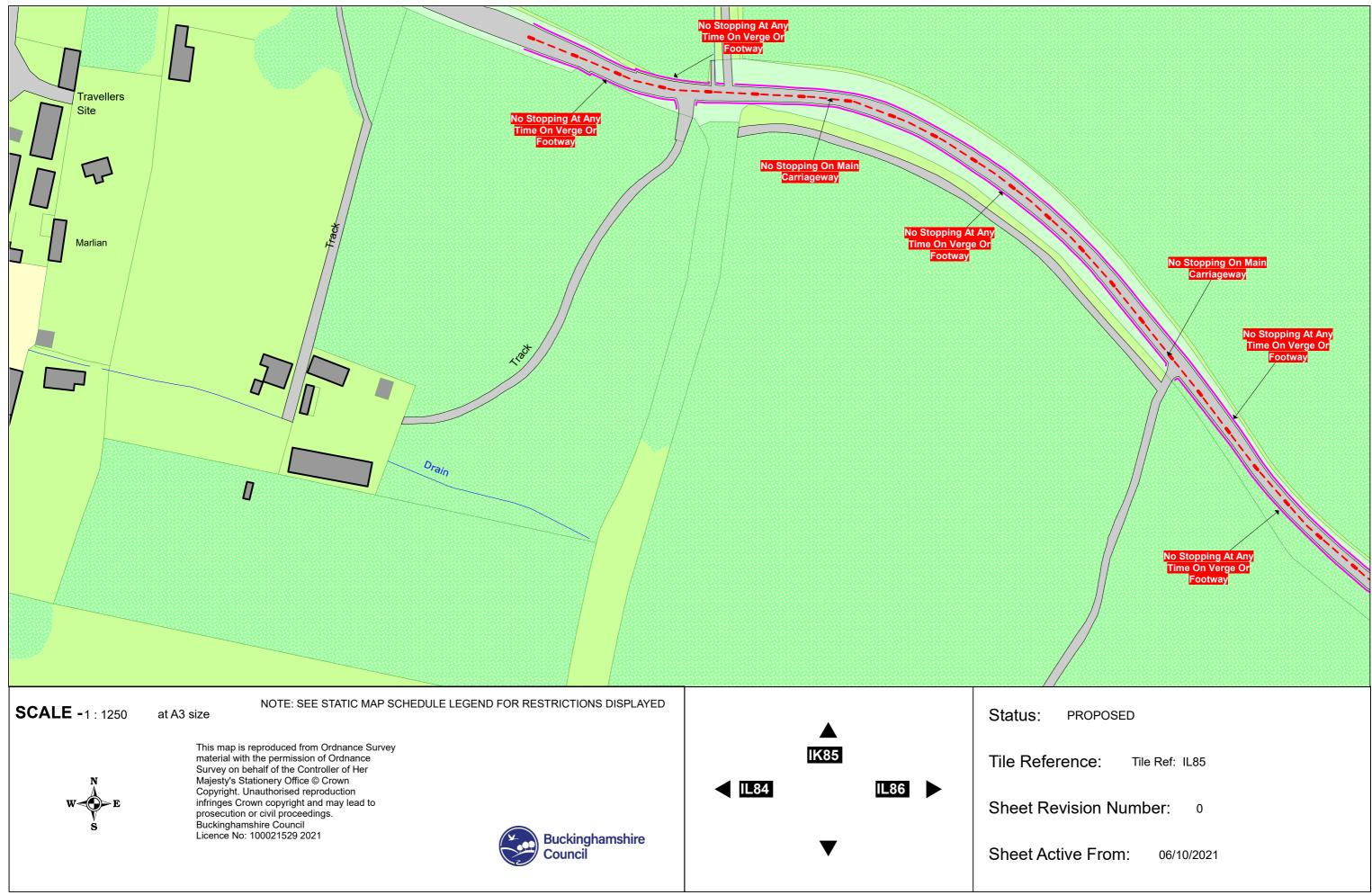
Pond Pond Track estricted Parking one No Waiting At Any ime No Loading At Any Time NOTE: SEE STATIC MAP SCHEDULE LEGEND FOR RESTRICTIONS DISPLAYED **SCALE -**1 : 1250 at A3 size Status: This map is reproduced from Ordnance Survey IJ86 material with the permission of Ordnance Tile Reference: Survey on behalf of the Controller of Her Majesty's Stationery Office © Crown IK85 Copyright. Unauthorised reproduction infringes Crown copyright and may lead to prosecution or civil proceedings. IL86 Buckinghamshire Council Licence No: 100021529 2021 Buckinghamshire Council

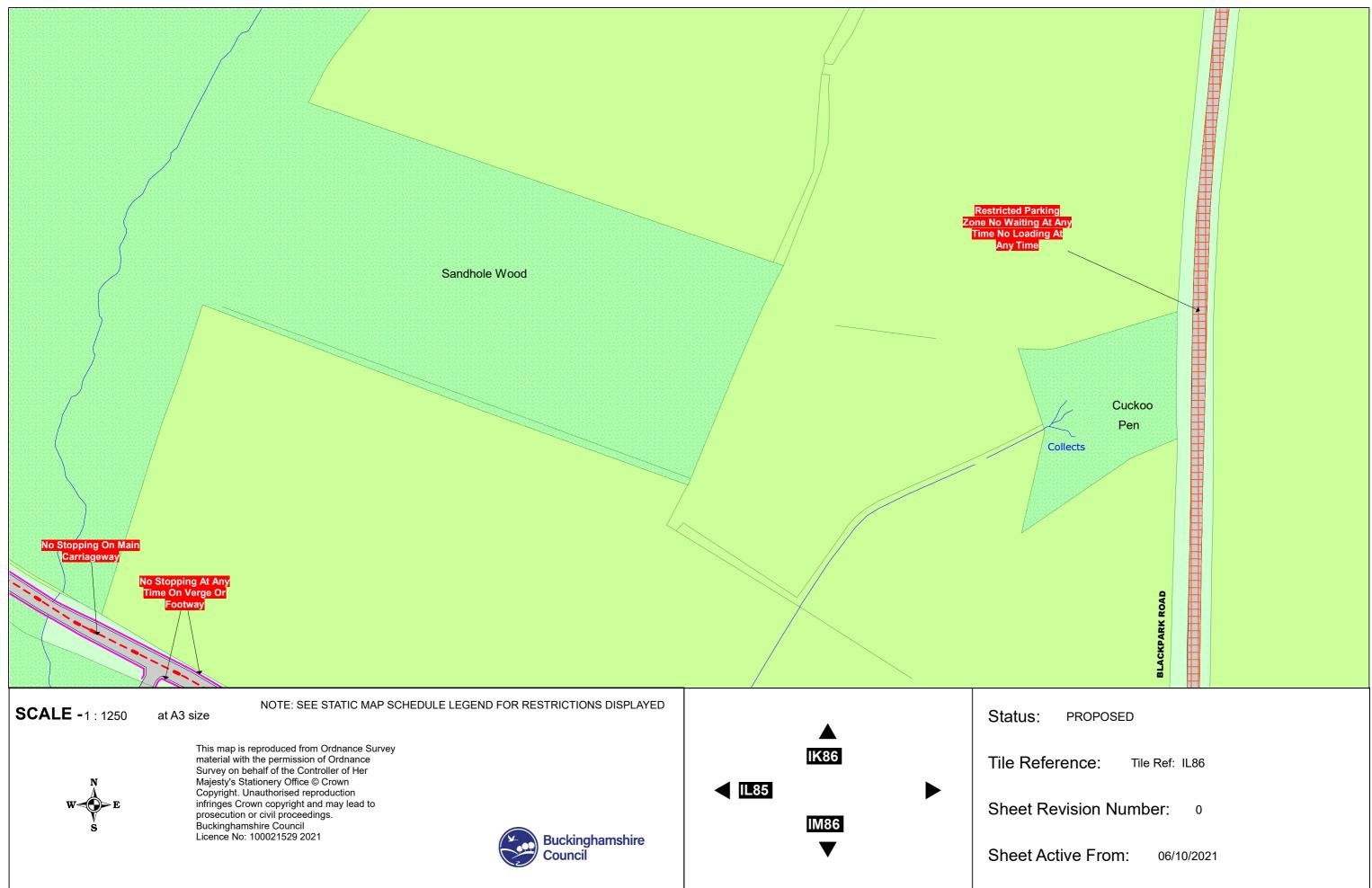






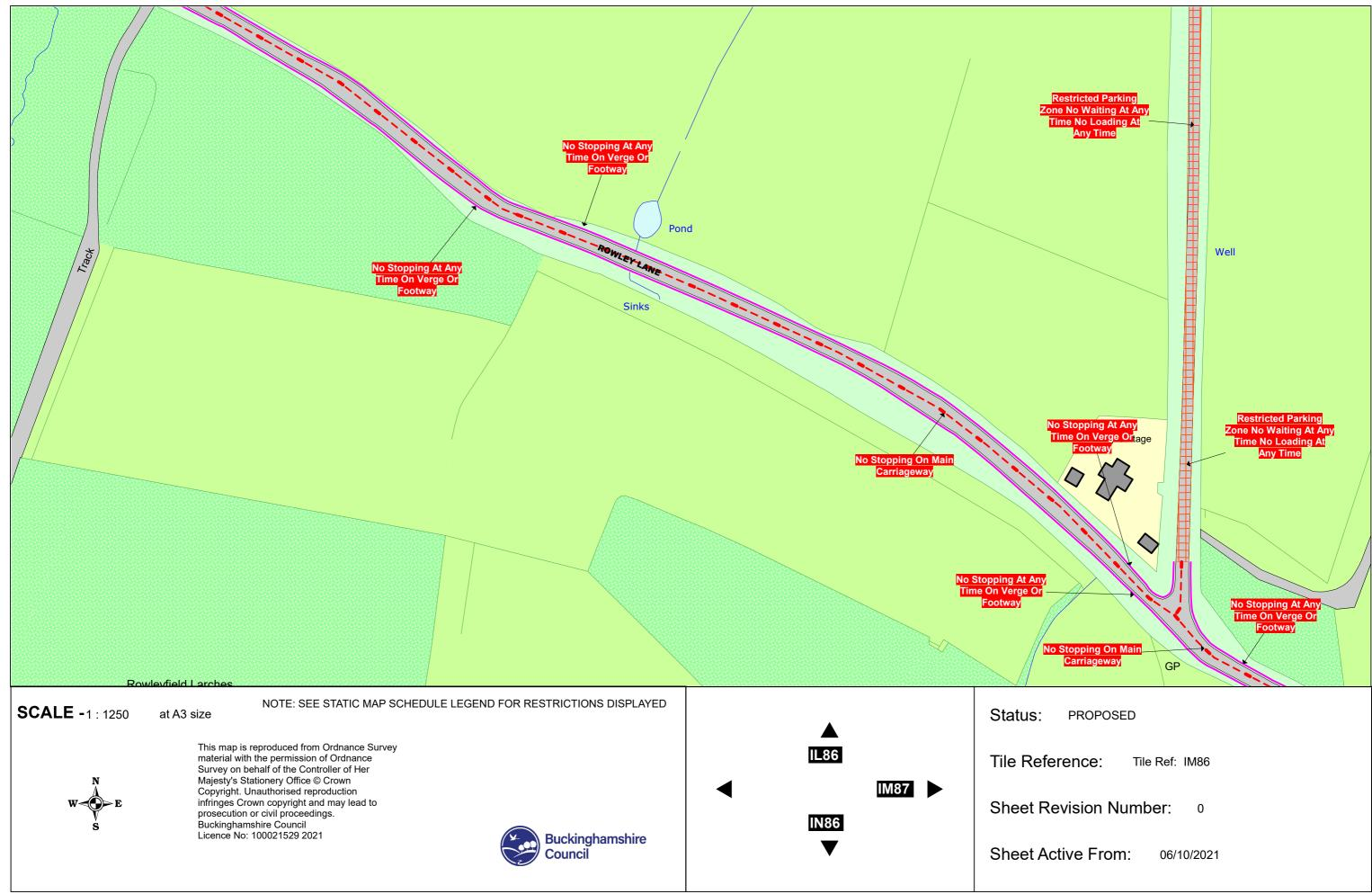






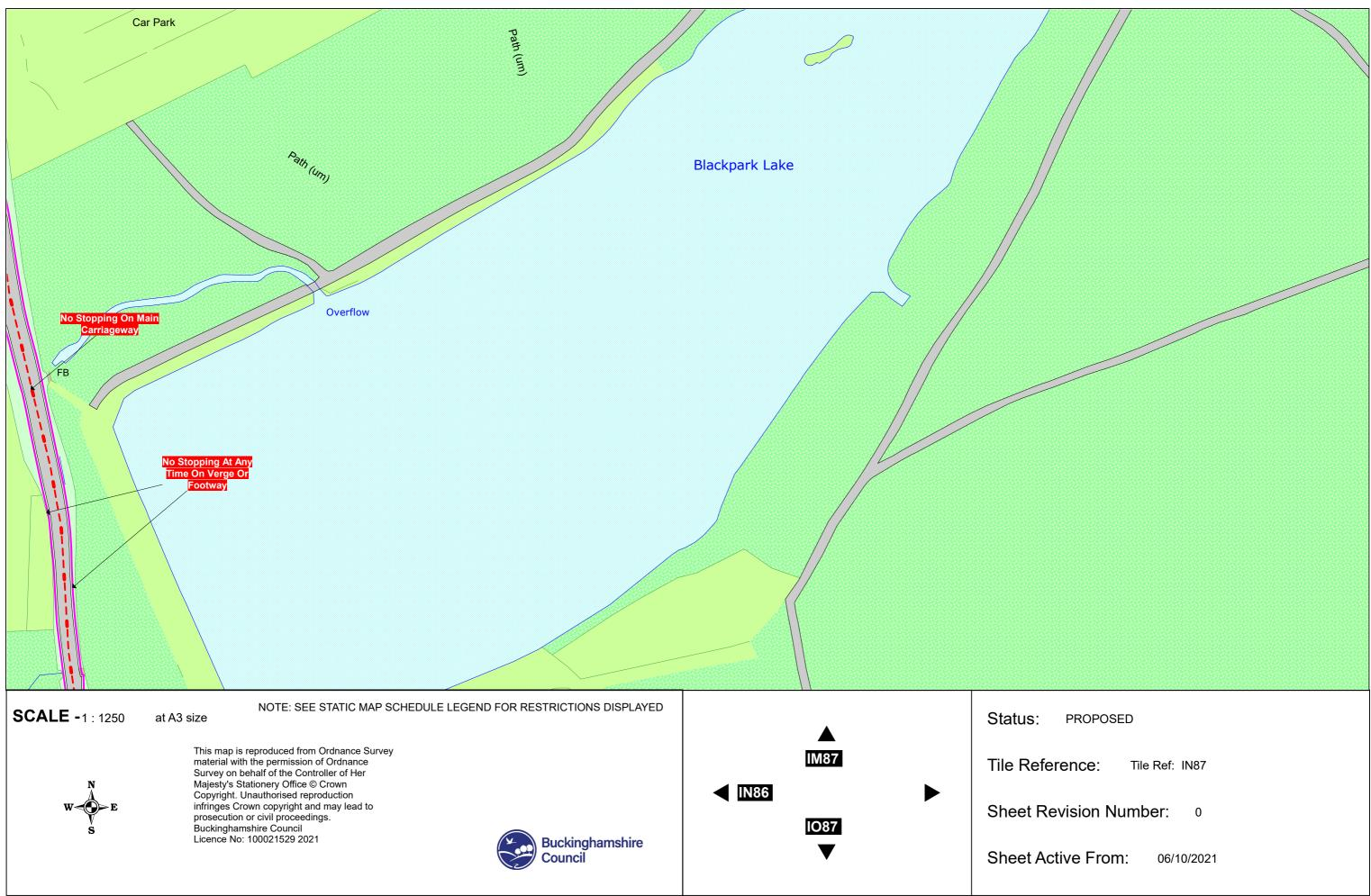
Pond Stopping At An ne On Verge O HAZELHURST ROAD BENTLEY PARK NOTE: SEE STATIC MAP SCHEDULE LEGEND FOR RESTRICTIONS DISPLAYED **SCALE -**1 : 1250 at A3 size Status: This map is reproduced from Ordnance Survey IL73 material with the permission of Ordnance Tile Reference: Survey on behalf of the Controller of Her Majesty's Stationery Office © Crown Copyright. Unauthorised reproduction infringes Crown copyright and may lead to prosecution or civil proceedings. Buckinghamshire Council Licence No: 100021529 2021 Buckinghamshire ▼ Sheet Active From: Council

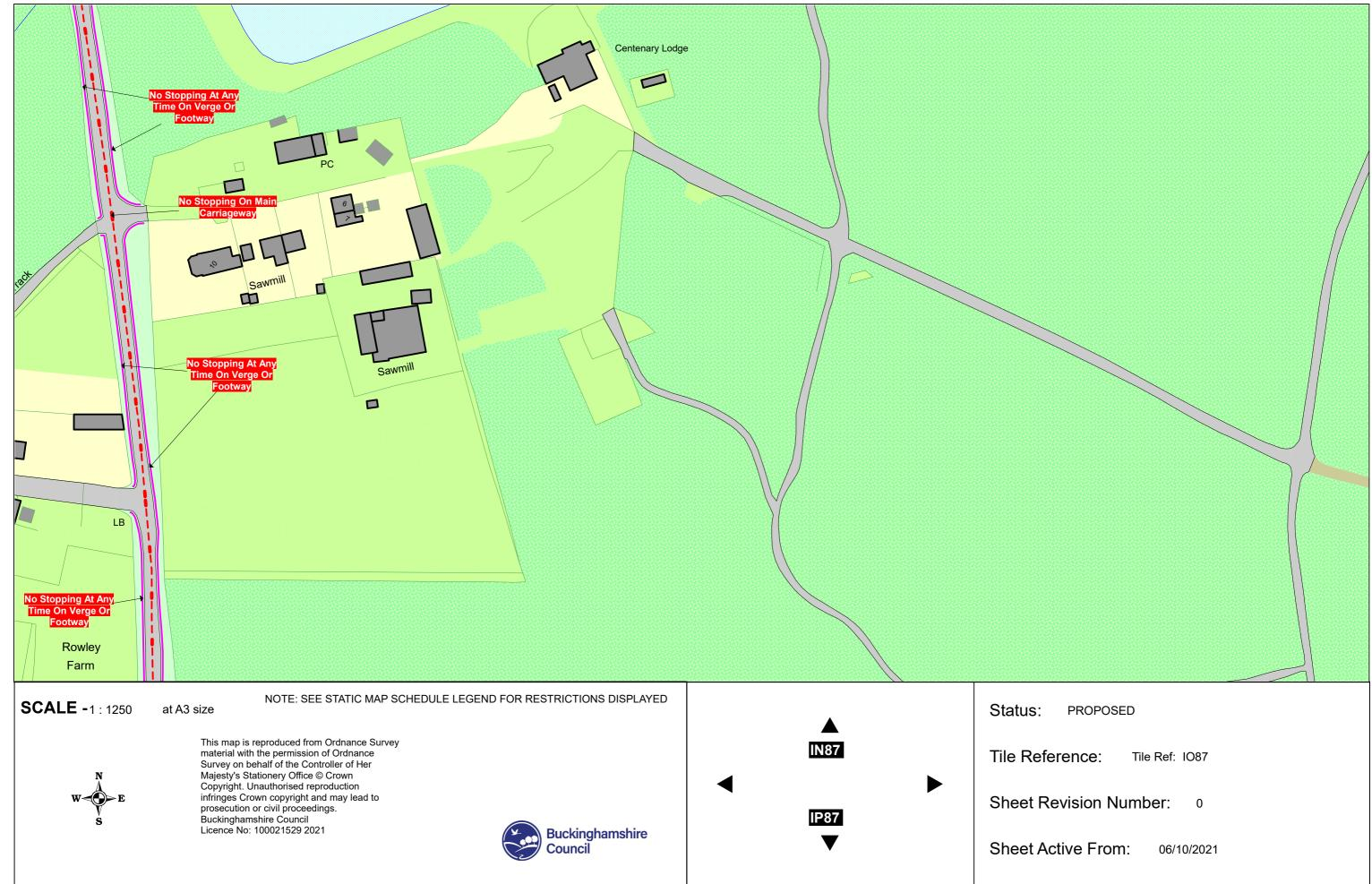


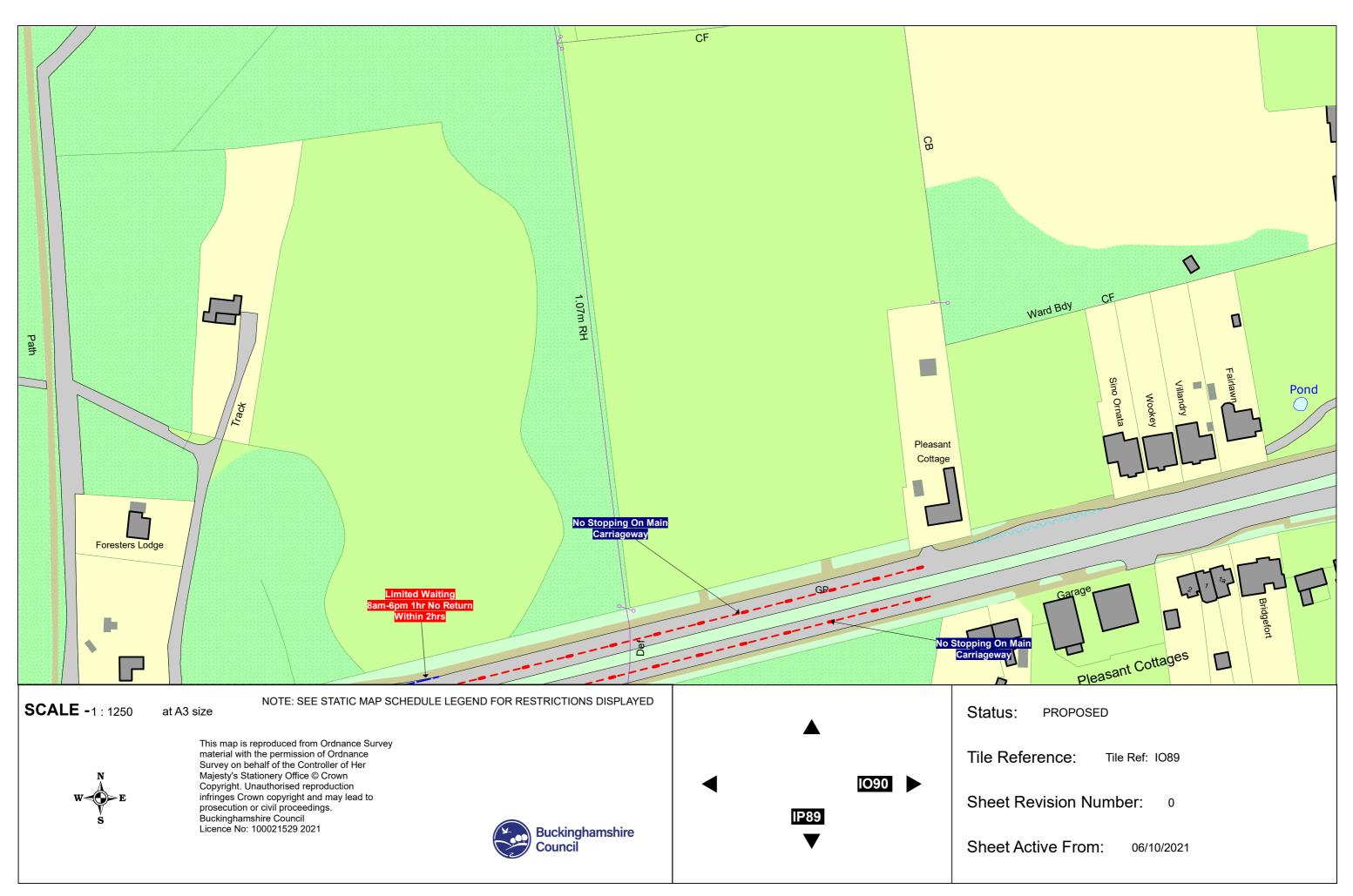


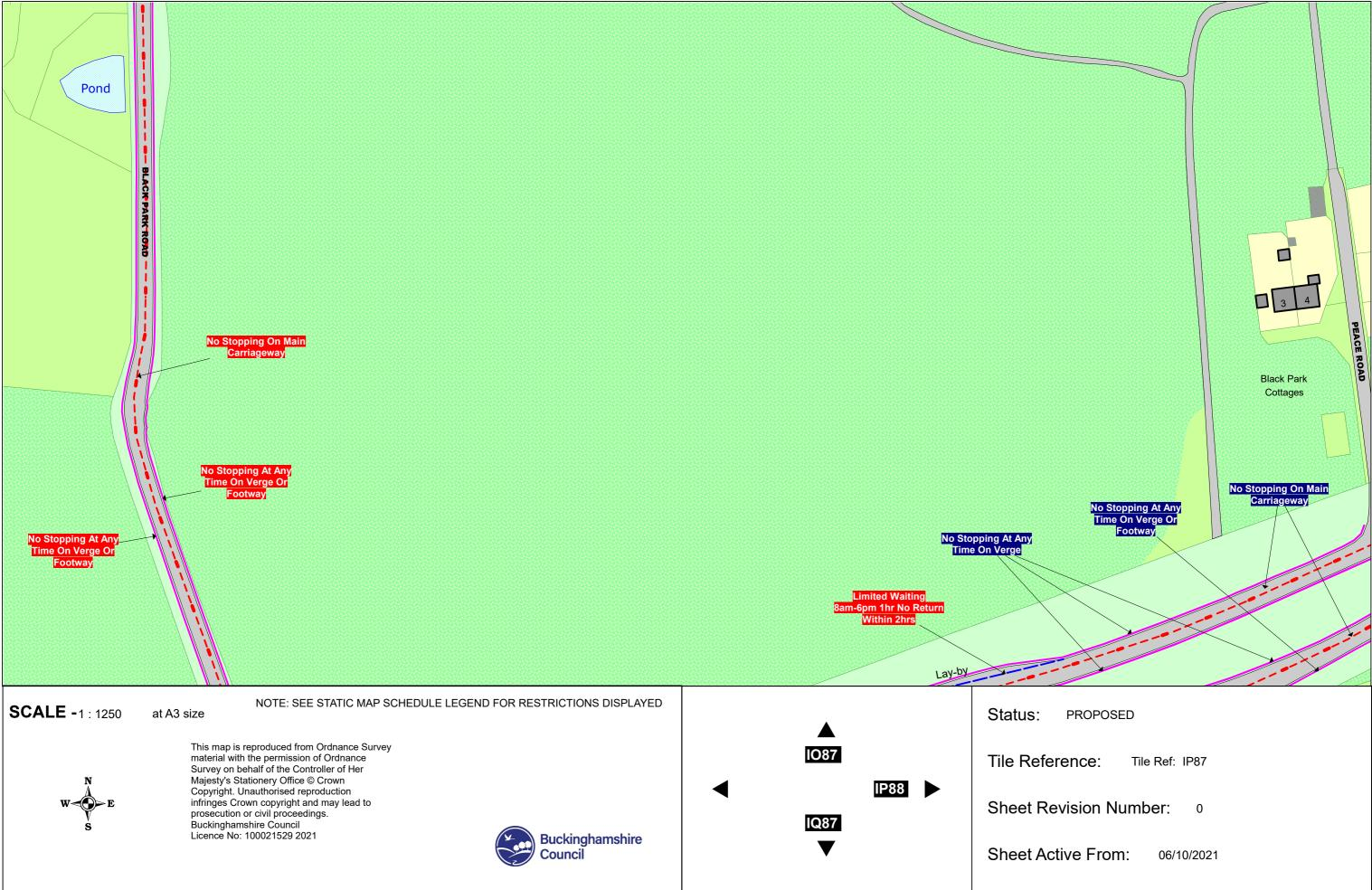


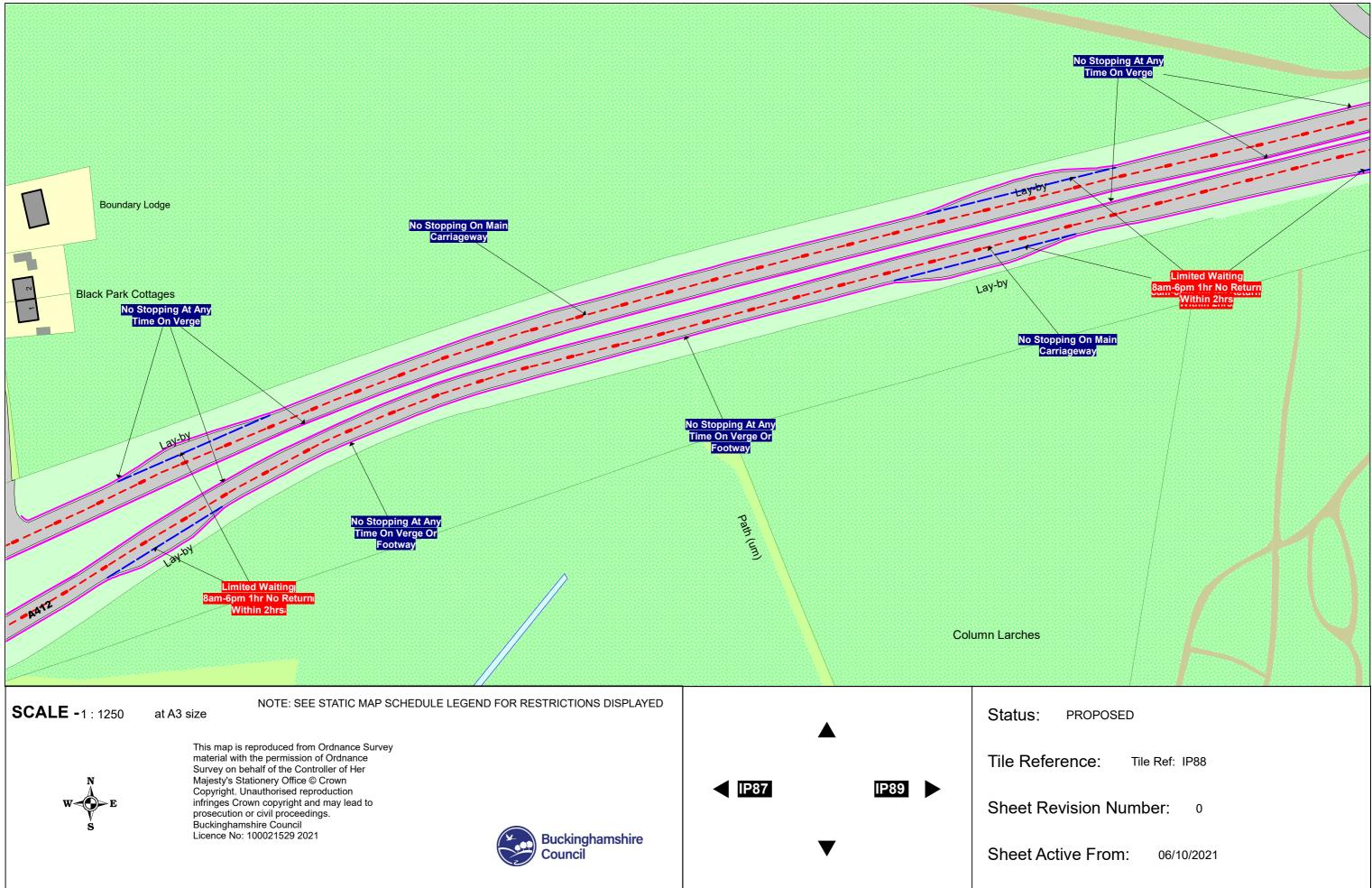


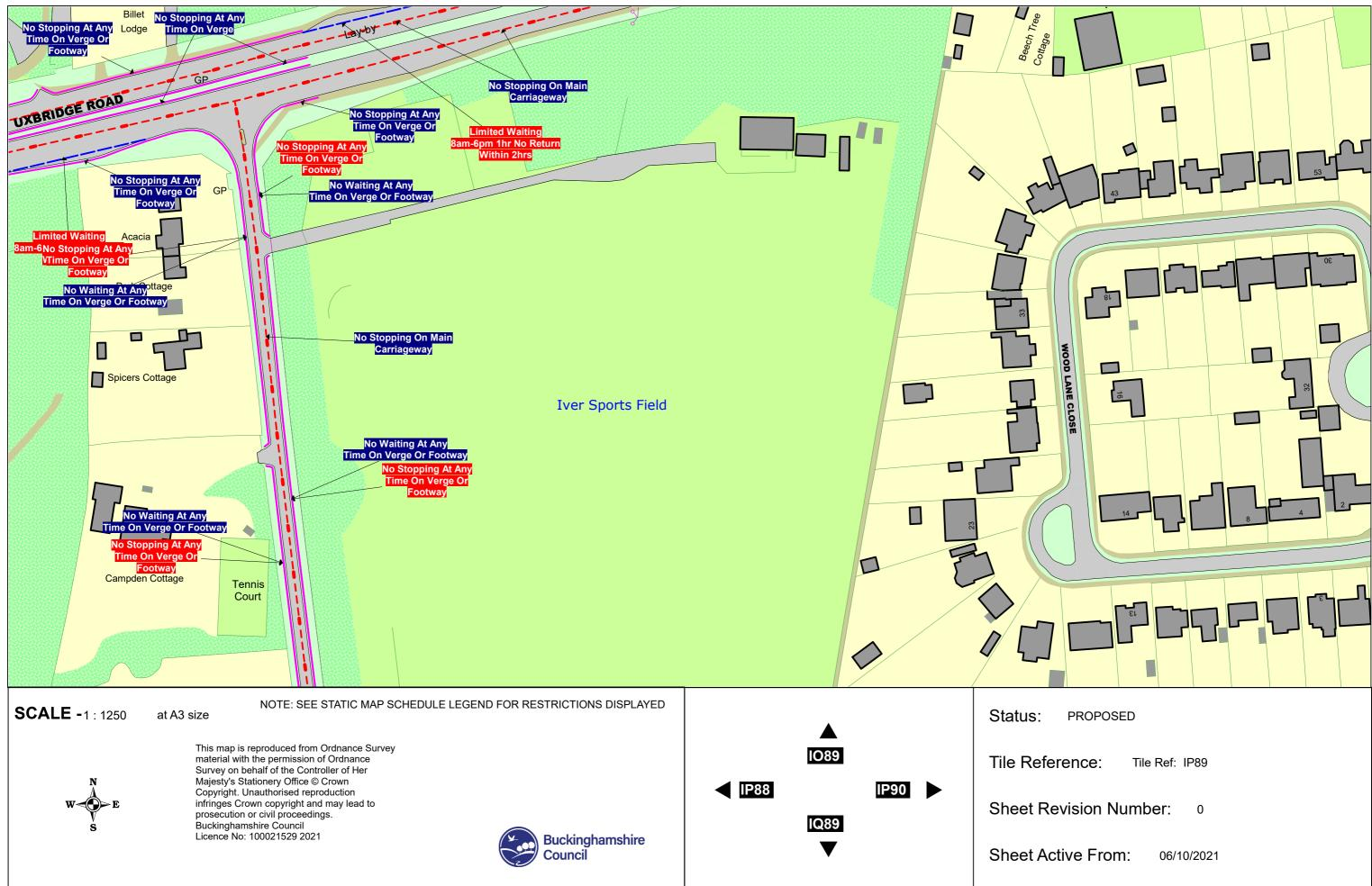


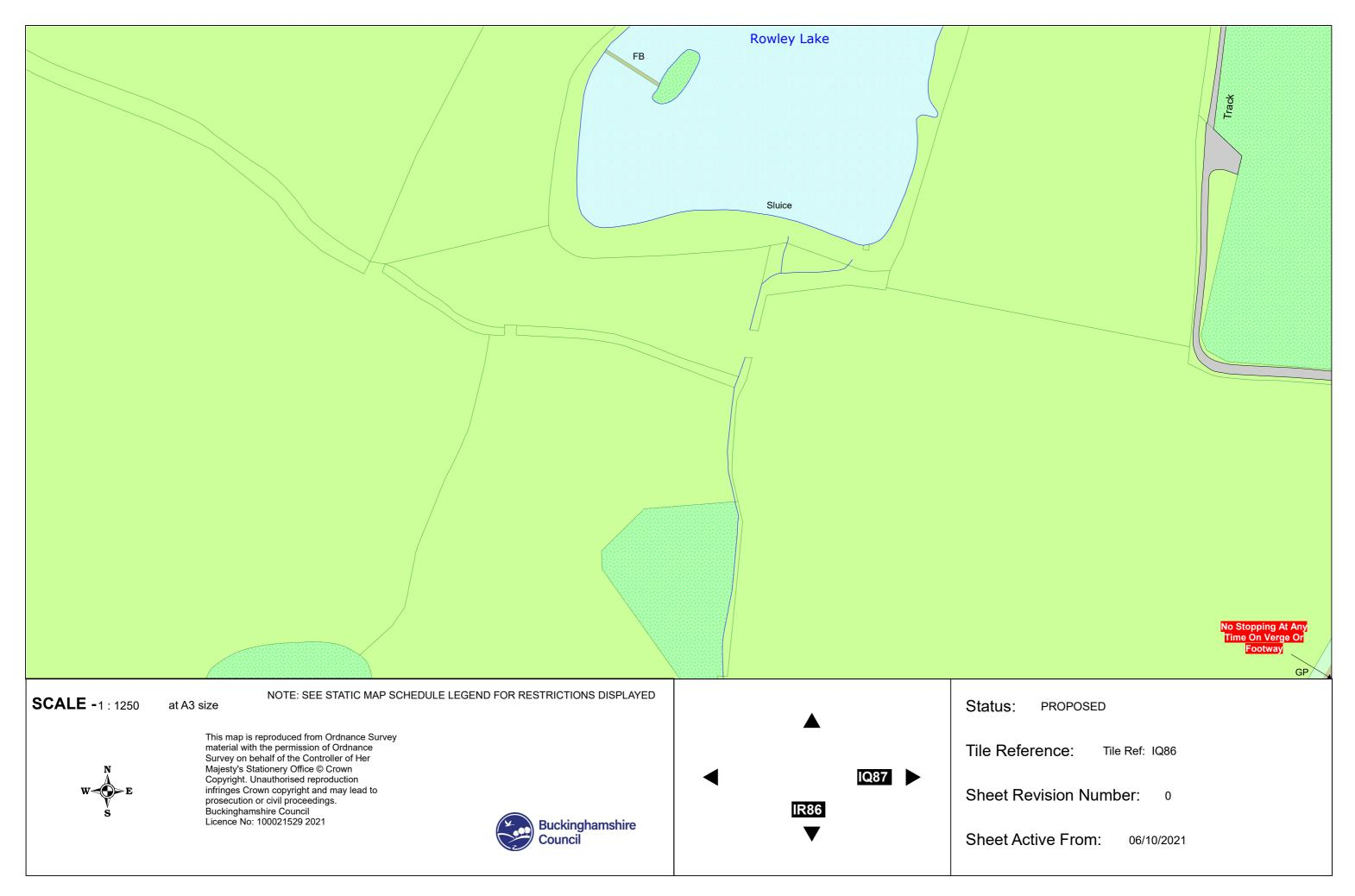


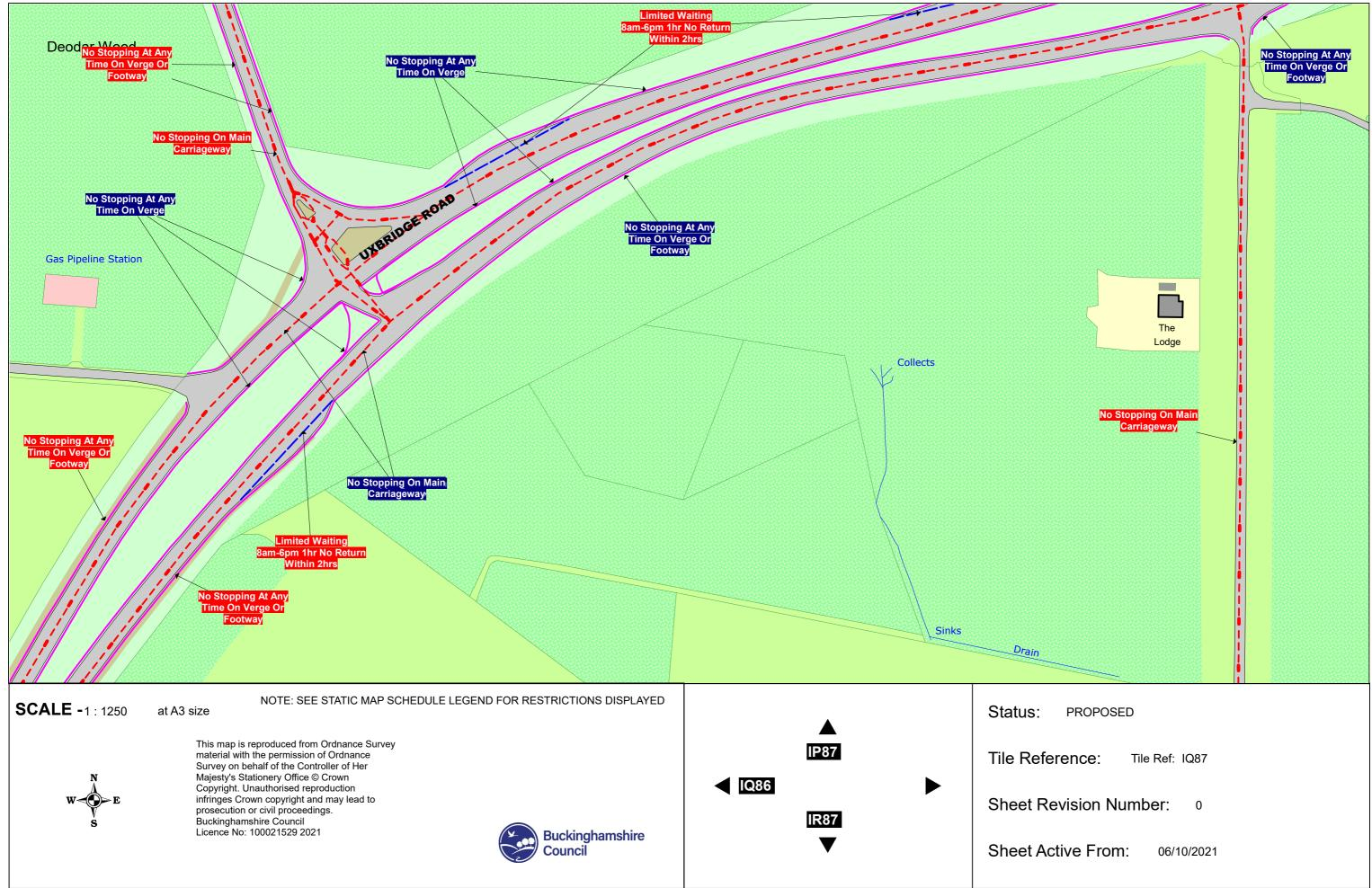


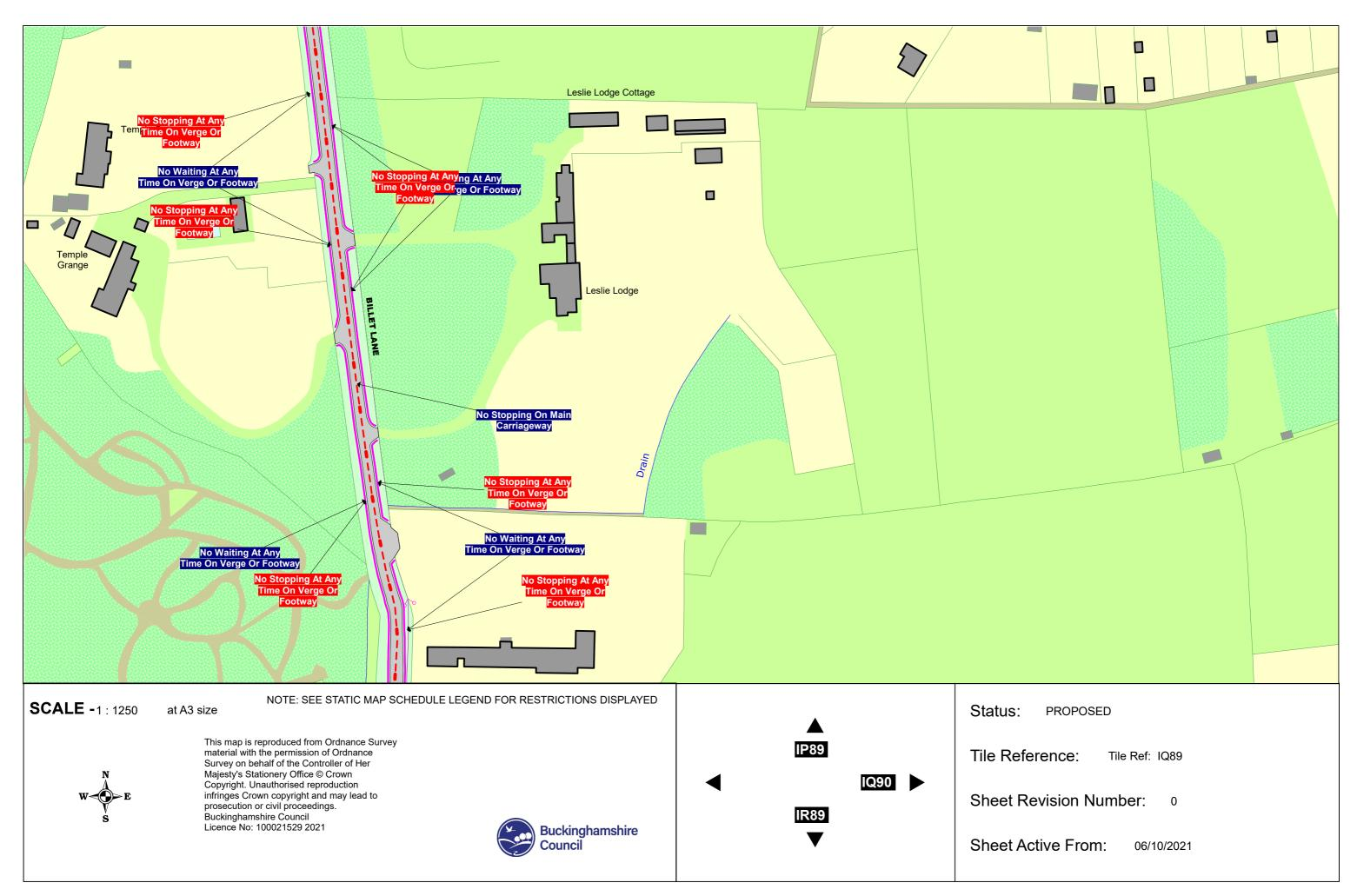


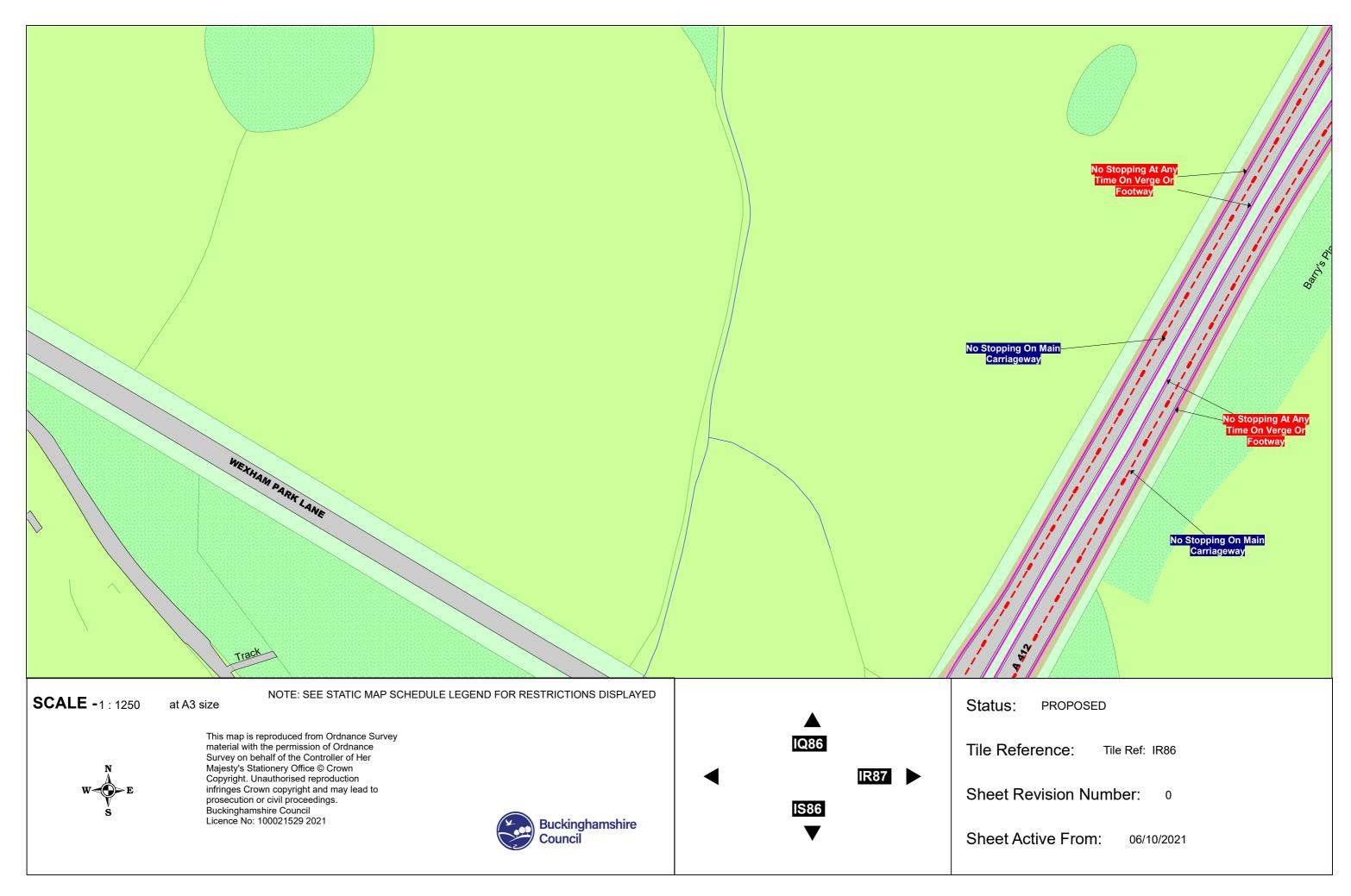





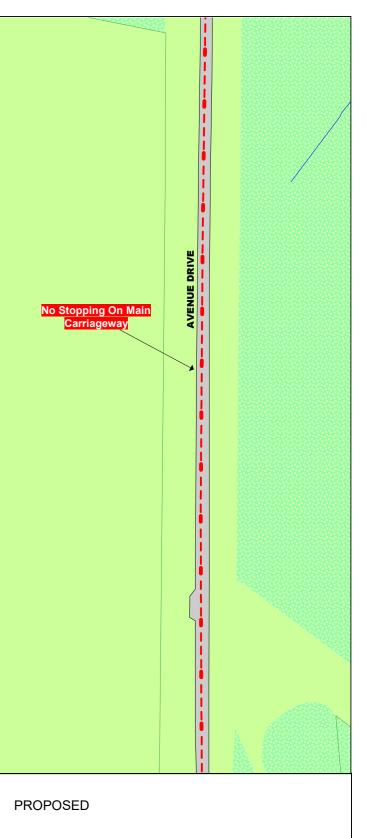








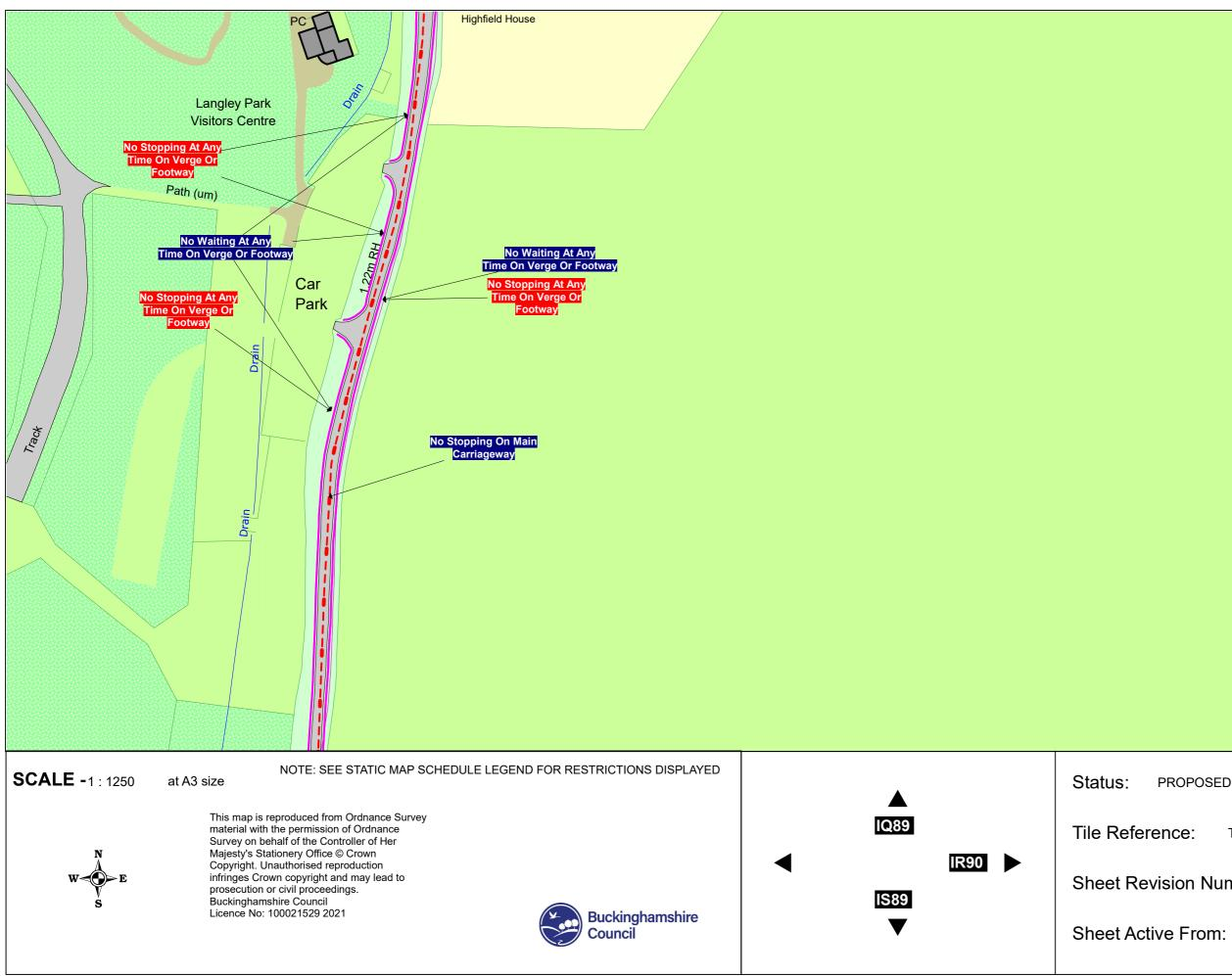




Tile Ref: IR87

Sheet Revision Number: 0

Sheet Active From: 06/10/2021

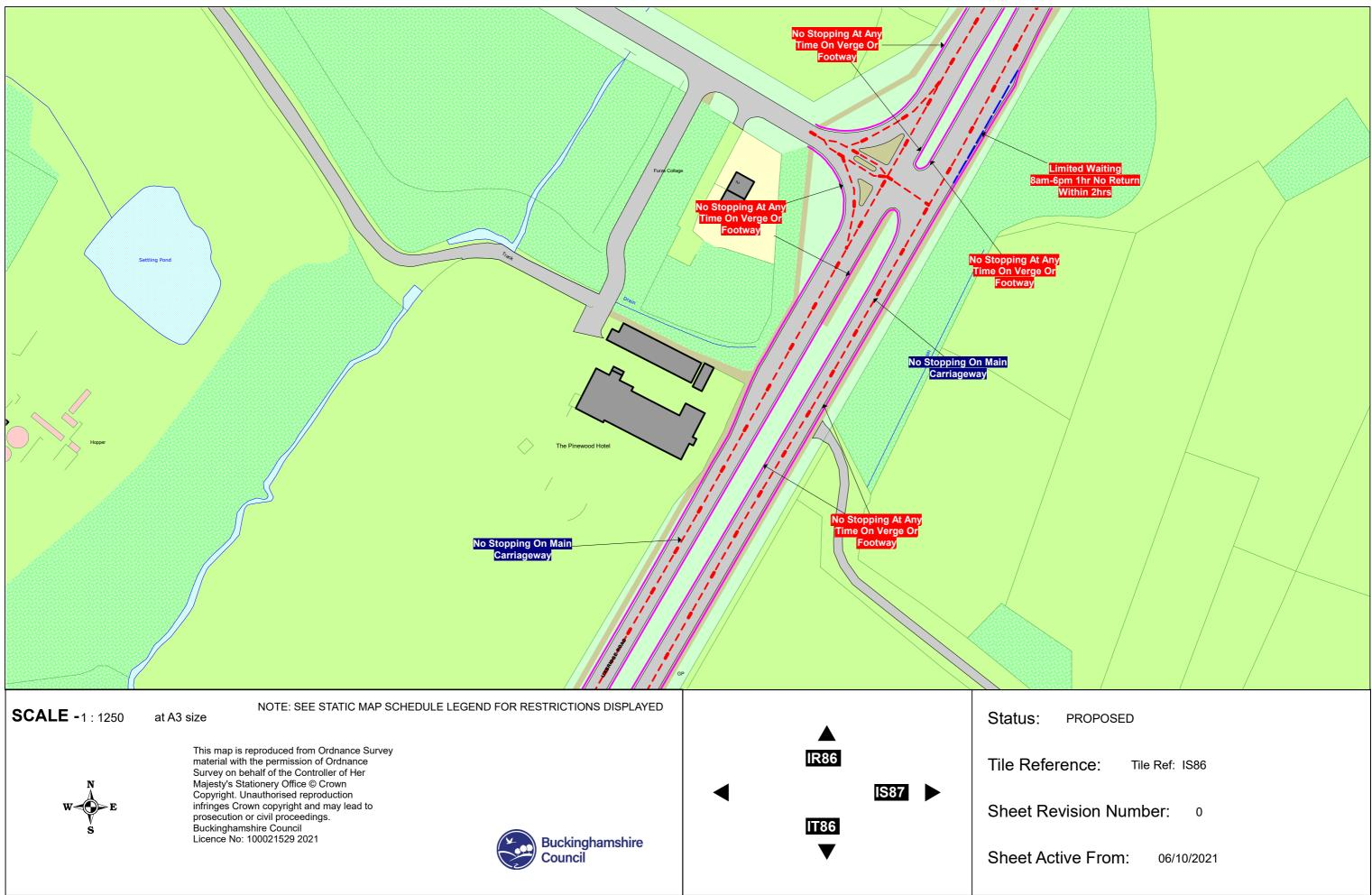


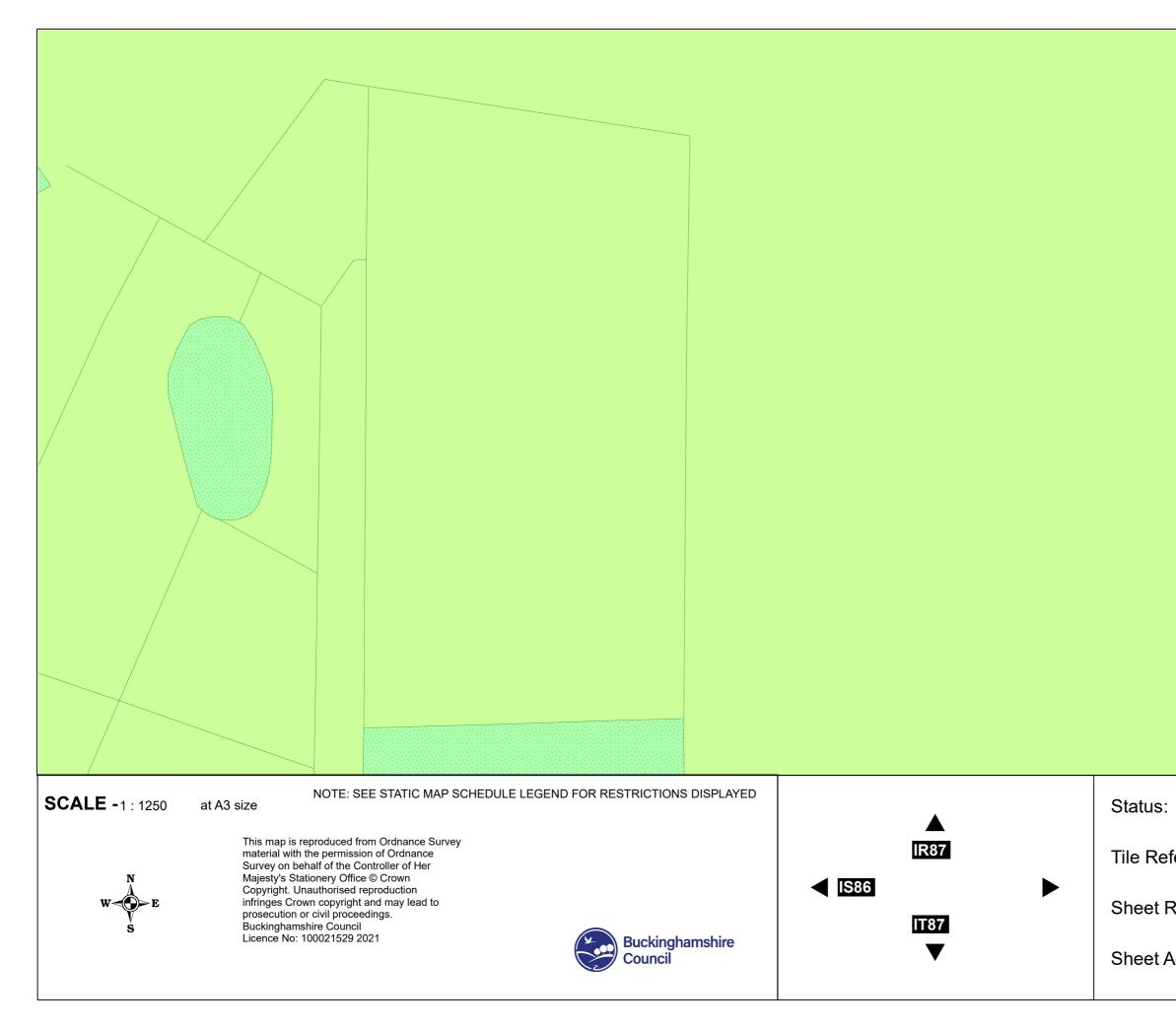
PROPOSED

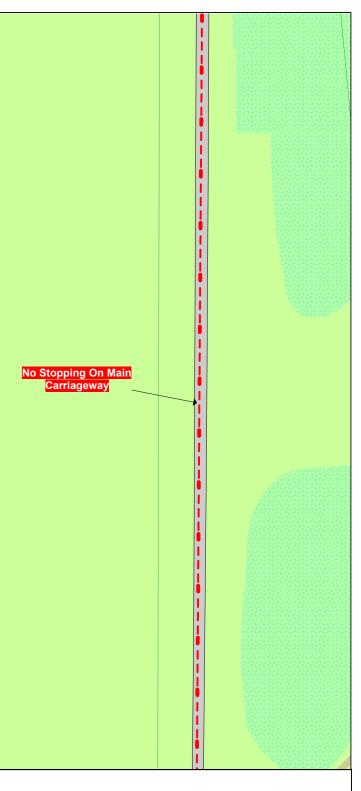
Tile Ref: IR89

Sheet Revision Number: 0

06/10/2021







PROPOSED

Tile Reference: Tile Ref: IS87

Sheet Revision Number: 0

Sheet Active From: 06/10/2021

